

WASHOE COUNTY

"Dedicated To Excellence in Public Service" www.washoecounty.us

STAFF REPORT BOARD MEETING DATE: April 28, 2020

DATE: March 13, 2020

TO: Board of County Commissioners

FROM: Julee Olander, Planner, Planning and Building Division, Community

Services Department, 328-3627, jolander@washoecounty.us

THROUGH: Mojra Hauenstein, Arch., Planner, Division Director, Planning & Building

Division, Community Services Department, 328-3619,

mhauenstein@washoecounty.us

SUBJECT:

Public Hearing: Second reading and possible adoption of an ordinance approving an "Amended and Restated Development Agreement (Sierra Reflections)" originally approved in 2008 (DA08-003) regarding Sierra Reflections Subdivision (approved in 2006 as Tentative Map TM06-001) for World Properties, Inc. The project is a 938-lot, single-family residential, common open space subdivision as authorized in Article 408 of the Washoe County Development Code. This agreement extends the deadline for filing the next in a series of final maps from June 14, 2020 to June 14, 2022;

And

To approve an amendment to conditions of approval for Tentative Subdivision Map Case Number TM06-001 (Sierra Reflections) to update and remove outdated language including the following:

- 1. Remove Department of Water Resources conditions; Truckee Meadows Water Authority (TMWA) is now the water provider;
- Remove Vector Control conditions; Washoe County District Health has updated conditions and added conditions for water and grading requirements;
- 3. Amend Fire Safety provisions with current fire code requirements; and
- 4. Remove two conditions and updated the other condition for the Regional Transportation Commission (RTC).

The project is bordered on the north by Pagni Lane, on the east by old US Highway 395, on the south and as far south as Little Washoe Lake in the Pleasant Valley area. The project encompasses a total of 29 parcels that total approximately 759.6 acres. The parcels are located within the South Valleys Area Plan. The property is located within the South Truckee Meadows/Washoe Valley Citizen Advisory Board boundaries and within Washoe County Commission District No. 2. (APNs 046-060-45 and 47; 046-080-40; 046-090-01, 04 through 18, and 23 through 26; and 046-100-02 through 04, 07, 09 and 10). (Commission District 2.)

SUMMARY

The Washoe County Commission is asked to conduct a second reading and possibly adopt an ordinance approving Development Agreement Case Number WAC19-0005. The Development Agreement, included as part of the ordinance, is for the purpose of an extension of time for the approved tentative subdivision map within the South Valleys planning area.

Washoe County Strategic Objective supported by this item: Safe, secure and healthy communities.

PREVIOUS ACTION

On April 14, 2020, the Board of County Commissioners (Board) conducted a first reading of an ordinance to Amended and Restated Development Agreement, which extends the date for recording the next final map until June 14, 2022 and amends the conditions of approval for Tentative Subdivision Map Case Number TM06-001 (Sierra Reflections) to update and remove outdated language.

On March 5, 2020, the applicant presented an update to the South Truckee Meadows/Washoe Valley CAB to renew the development agreement to June 14, 2022, and to update the original conditions of approval. The CAB recommended approval of these proposals.

On May 13, 2014, the Board of County Commissioners (Board) approved an amendment and restatement of the 2008 agreement, extending the deadline in NRS 278.360 for filing a final map until 2018, the filing deadline was further extended in accordance with that agreement by the Director until June 14, 2020.

On May 25, 2010, the Board approved an amendment and restatement of the 2008 agreement, extending the deadline in NRS 278.360 for filing a final map until June 14, 2012, the filing deadline was further extended in accordance with that agreement by the Director until June 14, 2014.

On May 2, 2008, the Board approved a development agreement extending the deadline in NRS 278.360 for filing a final map until June 14, 2009, the filing deadline was further extended in accordance with that agreement by the Director until 2010.

On June 14, 2006, the project received final approval from the Truckee Meadows Regional Planning Commission, as a project of regional significance, due to the number of lots approved.

On May 2, 2006, the Washoe County Planning Commission unanimously approved the Tentative Subdivision Map for Sierra Reflections, Case Number TM06-001.

BACKGROUND

The approved subdivision is the end result of a process and a series of approvals that date back more than twenty years. In 1984, the applicant received approval for a project, also called Sierra Reflections, that included a 250-room hotel, a casino and a 550-unit condominium complex. The land use designation for the property at that time was Resort Hotel and later Tourist Commercial. Later, the project was amended to include a golf course with the resort. During the 2002 Truckee Meadows Regional Plan Update the City of Reno proposed to include the project within their Sphere of Influence (SOI). The City and Washoe County finally came to the agreement that if the property were "down-zoned"

to a less intense residential use that the City would agree to roll back the Sphere of Influence from that area.

Washoe County initiated a Comprehensive (Master) Plan Amendment to re-designate the area as residential. That Comprehensive Plan Amendment was reviewed and unanimously recommended for approval by the Galena/Steamboat Citizen Advisory Board in May of 2004. The Comprehensive Plan Amendment was approved by the Washoe County Planning Commission in July of 2004, with a vote of five in favor and two opposed, with the total number of dwelling units allowed being 1090 over the entire property. The Washoe County Commission held a public hearing in August of 2004, and a subsequent hearing in September of 2004, which resulted in an approval of land use designations allowing 995 dwelling units. That Comprehensive Plan Amendment was then reviewed by the Truckee Meadows Regional Planning Agency and was found to be in conformance with the Regional Plan. In August 2005, the Planning Commission held a public hearing on a request for a Special Use Permit to construct a sanitary sewer line to serve this project. That Special Use Permit was heard by the Board in September 2005, and was approved.

The Tentative Subdivision Map approval allows a 938-lot, single-family residential, common open space subdivision as authorized in Article 408, Common Open Space Development, of the Washoe County Code Chapter 110 (Development Code). Lot sizes range from 8,000 square feet to 43,445 square feet, with an average of 13,722 square feet for detached homes. Included in the 938 lots are 147 townhouses on a footprint of 1,102 square feet.

The applicant has applied for the Development Agreement to be extended three times in April 2008, June 2010 and April 2014. The Development Agreement is now valid until June 14, 2020.

The applicant is seeking an approval of an amended and restated development agreement to extend the statutory deadline for filing a final map to June 14, 2022. The reason for the previous extension was for the lack of demand for housing due to the downturn in the economy. The applicant acknowledges that the house market has improved however the project still faces many issues that need to be resolved before work can move forward. The applicant states the following issues

- Construction of the Reach 3 and 4 sanitary sewer lines through Pleasant Valley and south meadows;
- The Jurisdictional Determination for Steam Creek and Browns Creek and approval from both the Army Corp of Engineers and Nevada State Environmental Protection Agency on a 4040 permit;
- Additional geotechnical investigation to accurately determine areas with solid rock and revise grading plans to minimize rock removal and blasting; and
- Develop a new water plan with Truckee Meadows Water Authority.

The submitted application further explains and details these issues, see attachment B. The applicant is confident that extending the agreement "will ensure the best possible project and allow development of Sierra Reflections to be successful".

PROCESS TO AMEND THE DEVELOPMENT AGREEMENT

Under NRS 278.0205 and Washoe County Code (WCC) Section 110.814.40, such an amendment must be made by ordinance after special notice and a public hearing. Attached as Attachment A is the proposed "Amended and Restated Development Agreement", which extends the date for recording the next final map until June 14, 2022 and amends the conditions of approval for Tentative Subdivision Map Case Number TM06-001 (Sierra Reflections) to update and remove outdated language. The agreement will terminate if the next map is not filed by then. Attached as Attachment A is the proposed Ordinance adopting the Attachment A-1 Agreement.

PERIODIC REVIEW OF COMPLIANCE BY DEVELOPER

As required by NRS 278.0205 (1) and WCC Section 110.814.35 the Director of Planning and Building has reviewed the Development Agreement and the status of the project and believes that the developer is in good faith compliance with the terms of the agreement.

COMPLIANCE WITH MASTER PLAN

NRS 278.0205 (2) and WCC Section 110.814.40 (b) require that when development agreements are adopted or amended, there must be a finding that the agreement is consistent with the Master Plan.

When the subdivision Tentative Map was approved, the Planning Commission determined that the development was consistent with the Master Plan. The Development Agreement did not change any uses, standards or policies that would be inconsistent with the Master Plan. Likewise, this amendment makes no changes to uses, standards or policies that would be inconsistent with the Master Plan. Only the time schedule for development is being changed.

FISCAL IMPACT

No fiscal impact is anticipated from the extension of the tentative subdivision map.

RECOMMENDATION

It is recommended that the Board of County Commissioners conduct a second reading and adopt an ordinance approving an Amended and Restated Development Agreement, which extends the date for recording the next final map until June 14, 2022 and amends the conditions of approval for Tentative Subdivision Map Case Number TM06-001 (Sierra Reflections) to update and remove outdated language.

If adopted, the Ordinance will be effective on May 8, 2020

POSSIBLE MOTION

Should the Board agree with staff's recommendation, a possible motion would be:

"Move to adopt Ordinance Number (insert ordinance number as provided by the County Clerk) having found the agreement to be consistent with the Master Plan, "Amended and Restated Development Agreement (Sierra Reflections)" originally approved in 2008 (DA08-003) regarding Sierra Reflections Subdivision (approved in 2006 as Tentative Map TM06-001) for World Properties, Inc. The project is a 938-lot, single-family residential, common open space subdivision as authorized in Article 408 of the Washoe County Development Code. This agreement extends the deadline for filing the next in a series of final maps from June 14, 2020 to June 14, 2022;

And

To approve an amendment to conditions of approval for Tentative Subdivision Map Case Number TM06-001 (Sierra reflections) to update and remove outdated language including the following:

- 1. Remove Department of Water Resources conditions; Truckee Meadows Water Authority (TMWA) is now the water provider;
- 2. Remove Vector Control conditions; Washoe County District Health has updated conditions and added conditions for water and grading requirements;
- 3. Amend Fire Safety provisions with current fire code requirements; and
- 4. Remove two conditions and updated the other condition for the Regional Transportation Commission (RTC).

The project is bordered on the north by Pagni Lane, on the east by old US Highway 395, on the south and as far south as Little Washoe Lake in the Pleasant Valley area. The project encompasses a total of 29 parcels that total approximately 759.6 acres. The parcels are located within the South Valleys Area Plan. The property is located within the South Truckee Meadows/Washoe Valley Citizen Advisory Board boundaries and within Washoe County Commission District No. 2. (APNs 046-060-45 and 47; 046-080-40; 046-090-01, 04 through 18, and 23 through 26; and 046-100-02 through 04, 07, 09 and 10)."

Attachments:

Attachment A & A-1 – Ordinance with Proposed Second Amendment to Development Agreement

 $Attachment \ B-Application$

cc:

Owner /Applicant: World Properties Inc, 4100 Joy Lake Road, Reno, NV, 89511,

Email: fred.woodside@att.com

Consultant: Krater Consulting Group PC, 226 California Avenue, Reno, NV 89509,

Email: ken@kenkraterconsultinggroup.com

Consultant: Lemons, Grundy & Eisenberg, 6005 Plumas Street, Third Floor, Reno, NV,

89519, Email: drb@lge.net

WORKING COPY INFORMATION ONLY

REGULAR TEXT: NO CHANGE IN LANGUAGE

STRIKEOUT TEXT: DELETED LANGUAGE

BOLD TEXT: NEW LANGUAGE

Notice: Per NRS 239B.030, this document does not contain personal information as defined in NRS 603A.040

Amended and Restated Development Agreement extends the Summary: deadline for filing the next in a series of final maps for the Sierra Reflections subdivision (Tentative Map Case Number TM06-001) to June 14, 2022, and to amend the approved 2006 conditions of approval.

BILL NO. ORDINANCE NO.

TITLE: An ordinance approving an "Amended and Restated Development Agreement (Sierra Reflections)" originally approved in 2008 (DA08-003) regarding Sierra Reflections Subdivision (approved in 2006 as Tentative Map TM06-001) for World Properties, Inc. The project is a 938-lot, single-family residential, common open space subdivision as authorized in Article 408 of the Washoe County Development Code. This agreement extends the deadline for filing the next in a series of final maps from June 14, 2020 to June 14, 2022;

And

To approve an amendment to conditions of approval for Tentative Subdivision Map Case Number TM06-001 (Sierra reflections) to update and remove outdated language including the following:

- 1. Remove Department of Water Resources conditions; Truckee Meadows Water Authority (TMWA) is now the water provider;
- 2. Remove Vector Control conditions; Washoe County District Health has updated conditions and added conditions for water and grading requirements;

- 3. Amend Fire Safety provisions with current fire code requirements; and
- 4. Remove two conditions and updated the other condition for the Regional Transportation Commission (RTC).

The project is bordered on the north by Pagni Lane, on the east by old US Highway 395, on the south and as far south as Little Washoe Lake in the Pleasant Valley area. The project encompasses a total of 29 parcels that total approximately 759.6 acres. The parcels are located within the South Valleys Area Plan. The property is located within the South Truckee Meadows/Washoe Valley Citizen Advisory Board boundaries and within Washoe County Commission District No. 2. (APNs 046-060-45 and 47; 046-080-40; 046-090-01, 04 through 18, and 23 through 26; and 046-100-02 through 04, 07, 09 and 10).

WHEREAS:

- A. A tentative subdivision map for the proposed Sierra Reflections Subdivision was approved on or about May 2, 2006 as TM06-001; and
- B. As set forth in the recitals to the attached amendment, the deadline for filing a final map under NRS 278.360 was under a Development Agreement entered into and approved by the Board of County Commissioners on March 18, 2008 and recorded on May 2, 2013 as Document 4232960, Official Records of Washoe County; and
- C. The deadline for filing a final map was further extended to June 14, 2014, under an Amended and Restated Agreement, as approved by the Board of County Commissioners on June 4, 2010 and recorded on June 10, 2010 as Document 3889997; and
- D. The deadline for filing a final map was further extended to June 14, 2018, with a possible further extension to June 14, 2020, at the discretion of the Director of Planning and Development for Washoe County, under an Amended and Restated Agreement, as approved by the Board of County Commissioners on May 13, 2014 and recorded on May 16, 2014 as Document 4354830; and
- E. For good cause appearing, the Board of County Commissioners desires to further amend and restate the development

agreement to further extend the deadline for filing a final map to June 14, 2022; and

- F. The Board has determined that the proposed amendment is consistent with the Master Plan for Washoe County.
- G. The Board determines that this action is being taken under NRS 278.0205, and therefore is not a rule within the meaning of NRS 237.060;

NOW THEREFORE, THE BOARD OF COUNTY COMMISSIONERS OF THE COUNTY OF WASHOE DOES HEREBY ORDAIN:

SECTION 1.

The "Amended and Restated Development Agreement (Sierra Reflections)" and amended conditions of approval attached hereto as Attachment A-1 are hereby APPROVED by this ordinance. The Chairman is authorized to execute and deliver it for recording in the official records of Washoe County.

SECTION 2. General Terms.

- 1. All actions, proceedings, matters and things heretofore taken, had and done by the County and its officers not inconsistent with the provisions of this Ordinance are ratified and approved.
- 2. The Chairman of the Board and the officers of the County are authorized and directed to take all action necessary or appropriate to effectuate the provisions of this ordinance. The District Attorney is authorized to make non-substantive edits and corrections to this Ordinance and the attached agreement.
- 3. All ordinances, resolutions, bylaws and orders, or parts thereof, in conflict with the provisions of this ordinance are hereby repealed to the extent only of such inconsistency. This repealer shall not be construed to revive any ordinance, resolution, bylaw or order, or part thereof, heretofore repealed.
- 4. Each term and provision of this ordinance shall be valid and shall be enforced to the extent permitted by law. If any term or provision of this ordinance or the application thereof shall be deemed by a court of competent jurisdiction to be in violation of law or public policy, then it shall be deemed modified, ipso facto, to bring it within the limits of validity or enforceability, but if it cannot be so modified, then it shall be excised from this ordinance. In

any event, the remainder of this ordinance, or the application of such term or provision to circumstances other than those to which it is invalid or unenforceable, shall not be affected.

5. This ordinance shall be in effect from and after its execution and publication as required by NRS 244.100 and any other enabling laws.

assage and Effective Date		
Proposed on	(month)	(day), 2020.
Proposed by Commissioner _		·
Passed on	(month)	(day), 2020.
Vote:		
Ayes:		
Nays:		
Absent:		
	ob Lucey, Chair	on.
W	ashoe County Commissi	OII
ATTEST:		
Nancy Parent, County Clerk		

This ordinance shall be in force and effect from and after the 8th day of the month of May of the year 2020.

AGREEMENT

THIS AGREEMENT ("Agreement") is made by and between **WORLD PROPERTIES**, **INC.**, a Nevada corporation (the "Landowner"), and the **COUNTY OF WASHOE**, a political subdivision of the State of Nevada, ("County").

1. GENERAL.

- 1.1 <u>Property</u>. The Landowner is the owner of real property located in Washoe County, Nevada consisting of approximately 760 acres in Pleasant Valley (the "Property") as more particularly described in Exhibit A, attached hereto.
- 1.2. Tentative Map. The Property has a County land use designation including General Rural, Medium Density Rural, Low Density Suburban, Medium Density Suburban, and Public/Semi Public Facilities with a total number of residential dwelling units allowed by the existing land use designations being 938. On May 5, 2006, the County issued its Action Order approving a tentative map application of the Landowner for the Property known as Tentative Subdivision Map Case File No. TM06-001 (Sierra Reflections) (the "Tentative Map") attached hereto as Exhibit B, with amended conditions of approval. The Tentative Map was a project of Regional Significance and received its final approval from the Truckee Meadows Regional Planning Commission on June 14, 2006. The development of the Property must be conducted pursuant to the provisions of the Tentative Map and the Washoe County Development Code (the "Code").
- 1.3 <u>Previous Final Maps</u>. Landowner has not recorded a final map for any portion of the project.
- 1.4 Prior Development Agreements. On March 18, 2008, June 14, 2010, and May 13, 2014 the parties entered into Agreements concerning the development of land (the "Prior Agreements") authorized by NRS 278.0201 and Article 814 of the Code. The Prior Agreements among other things provides for an extension of time for Landowner to record the first final map (the "Final Map") to June 14, 2020. The Prior Agreements are amended, restated and superseded in their entirety by this Agreement, and this Agreement constitutes an amendment to a development agreement(s) authorized by NRS 278.0205 and Section 110.814.40 of the Code. By approving this Agreement upon recommendation of the Director of Planning and Development, the Board of County Commissioners has reviewed the Prior Agreements and agreed to amend them hereby as provided in NRS 278.0205 and Section 110.814.35 of the Code. Pursuant to Section 110.814.35 of the Code. County acknowledges notice that the terms and conditions of the Prior Agreements have been complied with, and Landowner has demonstrated its good faith compliance with the terms of the Prior Agreements.
- 1.5 Next Final Map Requirement. Pursuant to NRS 278.360(1), unless the parties have entered into this agreement concerning the development of land authorized by NRS 278.0201, the Landowner must cause a final map (the "Final Map") to be submitted prior to the expiration of the current recorded Development Agreement by June 14, 2020.
- 1.6 <u>Circumstances Requiring an Extension of Time and Benefit to the County.</u> Additional time is requested to work through several issues related to this development which benefits both the developer and County. Key issues include 1) Construction of the Reach 3 and Reach 4 sanitary sewer lines through Pleasant Valley and South Meadows that will require an

amendment to the current approved reimbursement agreement with the county regarding surcharge payments based on current proposed connection plans from Reach 4 to Reach 3 south of Towne Drive. In addition, Reach 4 is planned for the west side of SR 430 through Pleasant Valley where the Nevada Department of Transportation (NDOT) is currently working with the Regional Transportation Commission on a joint use path along the west side of the highway. NDOT has expressed concern in reviewing Reach 4 plans before the alignment is set; 2) completion of a Jurisdictional Determination for Steamboat Creek and Browns Creek and approval from both the Army Corp of Engineers and Environmental Protection Agency on a 404 permit; 3) additional geotechnical investigation to accurately determine areas with solid rock and revision to grading plans to minimize the amount of rock that must be removed by blasting to reduce impacts on area residents. Engineering must also be completed to develop a grading plan to minimize cuts and fills and balance the site to avoid having to import or export material to lessen the impact to the local highway, SR 430; and 4) with the absorption of Washoe County Water Resources into the Truckee Meadows Water Authority, a new water plan must be developed to meet TMWA requirements that is compatible with TMWA facilities and systems.

The parties believe it is in the public interest to enter into this Agreement and provide, among other matters, additional time to design and establish phasing and financing for the infrastructure and construction of the development.

2. AGREEMENT CONCERNING DEVELOPMENT OF LAND.

- 2.1 <u>Compliance with NRS 278.0201 and Code</u>. This Agreement is an agreement concerning the development of land under NRS 278.0201 and Article 814 of the Code. The Landowner is the owner of fee title to the Property, and therefore has a legal interest in the Property. In compliance with NRS 278.0201(1), the following covenants, terms and conditions are set forth:
 - 2.1.1. The land which is subject to this Agreement is approximately 760 acres in Pleasant Valley, more particularly described in Exhibit A: Legal Description.
 - 2.1.2. The duration of this Agreement shall be for two (2) years from the date of signing by the Board of County Commissioners, provided that all the terms of this Agreement shall remain binding and enforceable regarding construction or development commenced, and any related permits, on any portion of the Property subject to a tentative map, a recorded final map or any use permit in existence at the time of expiration of this Agreement.
 - 2.1.3. This agreement shall terminate and, except as otherwise provided herein, all original conditions of approval for TM06-001 shall be in full force and effect upon recordation of the final map or the first final map in a series. Changes in federal, state or county law concerning public health, safety or welfare will apply to any final map or other permit. Final maps must then be filed in accordance with NRS 278.360.
 - 2.1.4. The permitted uses on the Property and the density or intensity of its use, are as provided in the Tentative Map and the Code. The permitted use of the Property pursuant to the Tentative Map is a 938-lot single family dwelling development on 760 acres, which complies with the Property's land use designation.

- 2.1.5. The maximum height and size of the proposed buildings will comply with the Tentative Map.
- 2.1.6. The provisions for the dedication of any portion of the Property for public use are as provided in the Tentative Map and the Code. As part of this common open space development there is a public trail planned through the Project that will provide access to and through common areas to adjoining properties. With the approval of this Agreement, the Landowner agrees to grant to the County a non-exclusive public trail easement as generally depicted on the Tentative Map on terms and conditions mutually acceptable to the County and the Landowner specifically reserving to the Landowner the right to relocate this easement as development of the Project proceeds.
- 2.1.7. Terms and conditions relating to construction and financing of necessary public improvements and facilities are in accordance with and as provided for in the Tentative Map and the Code, and will also be in accordance with any subdivision improvement agreements for future final maps.
- 2.1.8. Phasing and deadline dates for project grading and development with information on required bonding or other acceptable guarantees of performance and completion (Article 110.610 Washoe County Development Code) for each development phase or stage will be addressed with the submittal of each final map.
- 2.1.9 The next final map, to be a minimum of five lots, shall be recorded on or before the date of expiration of this Agreement. All successive final maps, if the Landowner chooses to record in a series, must include a minimum of five lots. Unless otherwise provided herein, the deadlines for any final maps shall be governed by NRS 278.360.
- 2.1.10 Development standards for the Project are set forth in the conditions and requirements of the Tentative Map, the Board of County Commission's Action Order dated May 5, 2006 attached hereto as Exhibit B, with amended conditions of approval, and future final maps.
- 2.1.11 No disturbance of any kind shall occur within any sensitive or critical stream zone buffer without an approved Special Use Permit.
- 2.2 <u>Code and Changes to the Law</u>. The parties agree that changes in federal, state or county law concerning public health, safety or welfare will apply to any final map or other permit.
- 2.3 <u>Public Notice</u>. Any and all public notices required to be given in connection with this amendment to the Prior Agreements shall be given in accordance with Section 110.814.25 of the Code.
- Assumption of Risk. The Landowner acknowledges and agrees that the Landowner is proceeding voluntarily and at its own risk in entering into this Agreement and without advice, promises or guarantees of any kind from the County, other than as expressly set forth herein. The Landowner waives any claims for damages against the county that might arise out of, or relate to, a subsequent court determination that this Agreement or any provision in it is invalid and/or

unenforceable, including any claim based on NRS 278.0233(1) regarding the requirements, limitations, or conditions imposed pursuant to this Agreement.

2.5 <u>Default and Termination of Agreement.</u> This Agreement shall become null and void, in the event of noncompliance with any term or deadline set forth in this Agreement if the breaching party fails to fully cure such noncompliance after reasonable written notice and opportunity to cure, and all proceedings concerning the Tentative Map shall be terminated, provided that all the terms of this Agreement shall remain binding and enforceable regarding construction or development commenced, and any related permits, on any portion of the Property subject to a tentative map, a recorded final map or any use permit in existence at the time of termination of this Agreement.

3. MISCELLANEOUS PROVISIONS.

- 3.1 <u>Time is of the Essence</u>. Time is of the essence of this Agreement.
- 3.2 <u>Waivers</u>. No waiver of any breach of any covenant or provision herein contained shall be deemed a waiver of any preceding or succeeding breach thereof, or of any other covenant or provision herein contained. No extension of time for performance of any obligation or act shall be deemed an extension of time for performance of any other obligation or act except those of the waiving party, which shall be extended by a period of time equal to the period of the delay.
- 3.3 <u>Assignability of the Agreement</u>. This Agreement shall be binding upon and inure to the benefit of all future successors in interest of the Property as described in Exhibit A (Legal Description), and the successor shall assume the duties and obligations under this Agreement.
- 3.4 <u>Entire Agreement</u>. This Agreement is the final expression of, and contains the entire agreement between, the parties with respect to the subject matter hereof and supersedes all prior understandings with respect thereto.
- 3.5 <u>Governing Law.</u> The parties hereto acknowledge that this Agreement has been negotiated and entered into in the State of Nevada. The parties hereto expressly agree that this Agreement shall be governed by, interpreted under, and construed and enforced in accordance with the laws of the State of Nevada and venue for any action shall be solely in state district court for Washoe County, Nevada.
- 3.6 <u>Days of Week</u>. If any date for performance herein falls on a Saturday, Sunday or holiday, pursuant to the laws of the State, the time for such performance shall be extended to 5:00 p.m. on the next business day.
- 3.7 <u>Written Amendments</u>. Amendments to this Agreement shall be defined as changes which are not in substantial compliance with the Tentative Map and this Agreement. Amendments, if any, shall be approved as provided in NRS 278.0205. Changes hereto which are in substantial compliance with the overall Tentative Map and this Agreement may be requested by Owners and approved or denied by the Director of Community Development. The Director of Community Development shall also decide whether or not a proposed change is in substantial compliance with

the overall Tentative Map. The Owners may appeal an adverse decision by the Director of Community Development to the Board of County Commissioners by written notice filed with the Director of Community Development, if filed within twenty (20) days of receipt of the notice of the adverse decision unless an appeal to the Board of Adjustment is required to occur first. No oral statements or representations subsequent to the execution hereof by either party are binding on the other party, and neither party shall have the right to rely on such oral statements or representations.

- 3.8 <u>Future Cooperation</u>. Each party shall, at the request of the other, at any time, execute and deliver to the requesting party all such further instruments as may be reasonably necessary or appropriate in order to effectuate the purpose and intent of this Agreement.
- 3.9 <u>Third Party Beneficiary Rights</u>. This Agreement is not intended to create any third-party beneficiary rights in any person not a party hereto.
- 3.10 <u>Interpretation</u>. The parties hereto acknowledge and agree that each has been given the opportunity to review this Agreement with legal counsel independently. The parties have equal bargaining power and intend the plain meaning of the provisions herein. In the event of an ambiguity in or dispute regarding the interpretation of the Agreement, the interpretation of this Agreement shall not be resolved by any rule of interpretation providing for interpretation against the party who causes the uncertainty to exist, or against the draftsmen. Except as otherwise specifically provided herein, nothing in this Agreement is intended to supersede or override the original terms of the Tentative Map and its Conditions of Approval.
- 3.11. <u>Counterparts</u>. This instrument may be executed in two or more counterparts, which, when taken together, shall constitute one and the same instrument. Any signature page of this instrument may be detached from any counterpart without impairing the legal effect of any signatures thereon and may be attached to another counterpart identical in form thereto, but having attached to it one or more additional signature pages.

[Signatures appear on following page]

[Signature page to Development Agreement]

IN WITNESS WHEREOF, the parties hereto have executed this Agreement as of the date above last written below.

LANDOWNER:	COUNTY:
WORLD PROPERTIES, INC., a Nevada CORPORATION By: Fudur O. Woodles Coate: 9/12/19	COUNTY OF WASHOE, a political subdivision of the State of Nevada, by its BOARD OF WASHOE COUNTY COMMISSIONERS
Name: Frederick D Woodside Title: Arthorized agent	By:, Chairman Date:
	ATTEST:
	, County Clerk

STATE OF NEVADA)	
COUNTY OF WASHOE)	
This instrument was acknowledg Frederick D. as as Authorized SUSAN G. DAVIS Notary Public - State of Nevada Appointment Recorded in Washoe County No: 99-87796-2 - Expires July 24, 2023	ed before me on September 12, 2019, by of World Properties, Inc., a Nevada corporation.
STATE OF NEVADA))ss. COUNTY OF WASHOE)	
	dged before me on April, 2009, by nmunity Development, County of Washoe.
	Notary Public
	My Commission Expires:

Exhibit "A

LEGAL DESCRIPTION OF PROJECT PROPERTY

DESCRIPTION

SIERRA REFLECTIONS SUBDIVISION

A parcel of land situated within Sections 13, 14 and 23, T17N, R19E, and Section 18, T17N, R20E, MDM, Washoe County, Nevada; more particularly described as follows:

Beginning at the northwest corner of said Section 18;

thence along the north line of said Section 18, S 89°25'39" E, 330.12 feet to the terminus of Pagni Lane;

thence along said terminus, S 02°52'29" E, 36.38 feet;

thence along the south line of said Pagni Lane the following five (5) courses and distances: N 89°44'46" E, 1012.27 feet;

on the arc of a 612.12 foot radius curve to the left through a central angle of 10°13'50" a distance of 109.30 feet to a point of reverse curvature;

on the arc of a 561.11 foot radius curve to the right through a central angle of 11°03'25" a distance of 108.28 feet to a point on the said north line of Section 18;

along said north line of Section 18, S 89°25'39" E, 730.02 feet;

S 87°36'44" E, 667.25 feet to a point on the westerly line of U. S. Highway 395;

thence along said westerly line the following nine (9) courses and distances:

on the arc of a 2050.00 foot radius curve to the left from a tangent bearing S 08°32'54" E through a central angle of 05°50'57" a distance of 209.28 feet;

S 14°23'51" E, 743.62 feet;

on the arc of a 1950.00 foot radius curve to the right through a central angle of 22⁵10'10" a distance of 754.51 feet;

S 19°07'09" W, 262.20 feet;

on the arc of a 1180.00 foot radius curve to the left through a central angle of 02°04'41" a distance of 42.80 feet;

N 70°50'30" W, 6.58 feet;

S 19°09'30" W, 703.91 feet;

N 89°16'28" W, 167.75 feet;

S 19°09'30" W, 472.78 feet to a point on the north-south centerline of said Section 18; thence along said north-south centerline N 00°28'08" E, 448.53 feet to the center of said Section 18;

thence along east-west centerline of said Section 18, N 89°16'28" W, 660.01 feet to the northeast corner of the NW1/4 NE1/4 SW1/4 of said Section 18;

thence along the north-south centerline of the said NE1/4 SW1/4 of said Section 18,

S 00°28'08" W, 1322.21 feet to the southeast corner of the SW1/4 NE1/4 SW1/4 of said Section 18;

thence along the east-west centerline of the SW1/4 of said Section 18, N 89°09'42" W, 333.42 feet to the northeast corner of the W1/2 NW1/4 SE1/4 SW1/4 of Section 18;

thence along the east line of said W1/2 NW1/4 SE1/4 SW1/4 of Section 18, S 00°29'00" W, 217.31 feet to a point on the northwesterly line of said U. S. Highway 395;

thence along said northwesterly line the following five (5) following courses and distances:

S 73°05'49" W, 1702.62 feet to a point on the west line of said Section 18;

along said west line of Section 18, S 00°46'13" W, 156.71 feet;

S 72°39'10" W, 176.57 feet;

on the arc of a non-tangent 1250,00 foot radius curve to the left from a tangent bearing S 72°58'25" W through a central angle of 22°01'32" a distance of 480.52 feet; S 71°25'58" W, 529.92 feet to a point on the south line of said Section 13; thence along said south line, S 89°00'31" W, 1548.93 feet to the south one quarter corner of said thence N 88°28'49" W, 2596.63 feet to the southwest corner of said Section 13; thence along the east line of said Section 23, S 01°20'54" W, 660.14 feet to the southeast corner of the N1/2 NE1/4 NE1/4 of said Section 23; thence along said south line of said N1/2 NE1/4 NE1/4 of Section 23, N 89°31'48" W, 1138.21 feet to a point on the easterly line of U. S. Highway 395 Freeway; thence along said easterly line the following twenty-four (24) courses and distances: N 27°25'39" E, 132.09 feet; N 18°58'21" E, 613.62 feet; N 14°53'55" E, 302.48 feet; N 27°25'39" E, 1246.72 feet; N 15°22'17" E, 294.99 feet; N 35°22'52" E, 410.04 feet; N 58°33'47" E, 134.38 feet; on the arc of a non-tangent 3789.36 foot radius curve to the right from a tangent bearing N 38°01'22" E through a central angle of 10°11'54" a distance of 674.49 feet; S 89°51'17" E, 345.00 feet; N 37°39'12" W, 270.48 feet; on the arc of a non-tangent 3838.57 foot radius curve to the right from a tangent bearing N 52°20'48" E through a central angle of 10°25'00" a distance of 697.87 feet; N 62°45'48" E, 474.02 feet; N 63°15'50" E, 650.74 feet; S 52°30'22" E, 264.13 feet; N 63°15'48" E, 86.44 feet; N 63°15'00" E, 28.39 feet; N 41°48'56" E, 246.74 feet; N 63°15'48" E, 803.80 feet; N 33°56'51" E, 170.99 feet; N 71°45'55" E, 299.98 feet; N 53°09'00" E, 185.70 feet; N 31°03'47" E, 412.27 feet; N 49°19'32" W, 32.81 feet; on the arc of a non-tangent 2165.35 foot radius curve to the left from a tangent bearing N 40°40'28" E through a central angle of 11°47'07" a distance of 445.39 feet to a point on the north line of said Section 13: thence along said north line, N 89°25'57" E, 717.68 feet to the point of beginning. Containing 758.99 acres, more or less.

Basis of bearings is Nevada State Plane Coordinate System, West Zone Grid, NAD83/94.

C and M Engineering 5488 Reno Corporate Drive, Suite 200B Reno, NV 89511

Exhibit "B"

ACTION ORDER, WITH AMENDED CONDITIONS OF APPROVAL



Community Development

"Dedicated to Excellence in Public Service"

Adrian P. Freund, AICP, Community Development Director



ACTION ORDER

May 5, 2006

Fred Woodside World Properties 4100 Joy Lake Road Reno, NV 89511

Dear Applicant:

As filed with the Department of Community Development, the Washoe County Planning Commission, at its regular meeting of May 2, 2006, approved the following, with ninety-six (96) conditions:

TENTATIVE SUBDIVISION MAP CASE NO. TM06-001 (SIERRA REFLECTIONS) - To develop a 938-lot, single-family residential, common open space subdivision as authorized in Article 408 of the Washoe County Development Code. Lot sizes range from 8,000 square feet to 43,445 square feet, with an average of 13,722 square feet for detached homes. Included in the 938 lots are 147 townhouses on a footprint of 1,102 square feet. Due to the number of lots proposed to be created, this is a project of regional significance. The project is bordered on the north by Pagni Lane, on the east by US Highway 395 South and as far south as Little Washoe Lake in the Pleasant Valley area. The project encompasses a total of 29 parcels that total approximately 759.6 acres. The parcels have mixed land use designations including; General Rural (GR ±251.66 acres), Medium Density Rural (MDR ±96.46 acres), Low Density Suburban (LDS ±73.39 acres), Medium Density Suburban (MDS ±329.59 acres) and Public and Semi-Public Facilities (PSP ±8.51 acres), the total number of residential dwellings allowed by the existing land use designations is 1087. The parcels are located within the South Valleys Area Plan, and are situated in portions of Sections 13, 14 and 23, T17N, R19E, and Section 18, T17N, R20E MDM, Washoe County, Nevada. The property is located within the Citizen Advisory Board boundaries of Galena-Steamboat and West Washoe Valley and within Washoe County Commission District No. 2. (APNs 046-060-45 and 47; 046-080-40; 046-090-01, 04 through 18, and 23 through 26; and 046-100-02 through 04, 07, 09 and 10)

The approval of the tentative subdivision map was based on the following findings:

- 1. <u>Plan Consistency.</u> That the proposed map is consistent with the Comprehensive Plan and any specific plan;
- 2. <u>Design or Improvement.</u> That the design or improvement of the proposed subdivision is consistent with the Comprehensive Plan and any specific plan; and that the recent comprehensive plan amendment for that property anticipated the development of residential rather than commercial development.

Letter to:

Fred Woodside, World Properties

Subject:

Tentative Subdivision Map No. TM06-001

Date:

May 5, 2006

Page:

e: 2

- 3. <u>Type of Development.</u> That the site is physically suited for the type of development proposed; and the common open space design protects two significant hydrologic resources (as defined by Article 418 of the Washoe County Development Code) and historic resources, being two railroad trestles from the Virginia and Truckee Railroad;
- 4. <u>Availability of Services.</u> That the subdivision will meet the requirements of Article 702, Adequate Public Facilities Management System;
- 5. <u>Fish or Wildlife.</u> That neither the design of the subdivision nor any proposed improvements is likely to cause substantial environmental damage, or substantial and avoidable injury to any endangered plant, wildlife or their habitat, and in fact facilitates their co-existence with the built environment.
- 6. <u>Public Health.</u> That the design of the subdivision or type of improvement is not likely to cause significant public health problems;
- 7. <u>Easements.</u> That the design of the subdivision or the type of improvements will not conflict with easements acquired by the public at large for access through, or use of property within, the proposed subdivision;
- 8. <u>Access.</u> That the design of the subdivision provides any necessary access to surrounding, adjacent lands, with easements to two adjacent parcels, and provides two accesses to US Highway 395 South;
- 9. <u>Dedications.</u> That any land or improvements to be dedicated to the County is consistent with the Comprehensive Plan;
- 10. <u>Energy.</u> That the design of the subdivision provides, to the extent feasible, for future passive or natural heating or cooling opportunities in the subdivision; and
- 11. <u>Reasoned Consideration.</u> That the Planning Commissioners gave reasoned consideration to the information contained within the staff report and information received during the meeting.

Unless appeals are filed in the time period stipulated in the Washoe County Development Code, the decision by the Planning Commission is final.

Yours truly,

Adrian P. Freund, AICP

Director and Secretary to the Planning Commission

APF/RP-GJ/cm (TM06-001f1)

xc: Ken Krater, K. Krater Consulting, 571 Ridge Street, Reno, NV 89501 Sam Chacone, C&M Engineering, 9498 Double R Boulevard, Suite B, Reno, NV 89501 Letter to:

Fred Woodside, World Properties

Subject:

Tentative Subdivision Map No. TM06-001

Date:

May 5, 2006

Page:

3

xc: Blaine Cartlidge, Civil Division, District Attorney's Office; Douglas Coulter, Environmental Division, District Health Department; Marge Clausen, Assessor's Office (CAAS); Theresa Wilkins, Chief Appraiser, Assessor's Office; David Lindsey, Department of Water Resources; Engineering Division; Reno Fire Department, Daniel Birkel, Fire Protection Plans Examiner, Fire Protection Bureau; Nevada Division of Forestry, 885 Eastlake Boulevard, Carson City, NV 89701-9167; Regional Transportation Commission, Attn: Debra Goodwin, 600 Sutro Street, Reno, NV 89502; Vanessa Dunnican, Public Policy, Accountability & Assessment, Washoe County School District, PO Box 30425, Reno, NV 89520-3425; Truckee Meadows Regional Planning Agency, Chamber Towers, 1 East First Street, Suite 900, Reno, NV 89501-1625; Chair, East Washoe Valley Citizen Advisory Board; Chair, West Washoe Valley Citizen Advisory Board; Karena Miller, Community Outreach Coordinator



Conditions of Approval

Tentative Subdivision Map Case Number TM06-001

The project approved under Tentative Subdivision Map Case Number TM06-001 shall be carried out in accordance with the conditions of approval granted by the Board of County Commission on April 28, 2020. Conditions of approval are requirements placed on a permit or development by each reviewing agency. These conditions of approval may require submittal of documents, applications, fees, inspections, amendments to plans, and more. These conditions do not relieve the applicant of the obligation to obtain any other approvals and licenses from relevant authorities required under any other act.

<u>Unless otherwise specified</u>, all conditions related to the approval of this tentative subdivision map shall be met or financial assurance must be provided to satisfy the conditions of approval prior to the recordation of a final parcel map. The agency responsible for determining compliance with a specific condition shall determine whether the condition must be fully completed or whether the applicant shall be offered the option of providing financial assurance. All agreements, easements, or other documentation required by these conditions shall have a copy filed with the County Engineer and the Planning and Building Division.

Compliance with the conditions of approval related to this tentative subdivision map is the responsibility of the applicant, his/her successor in interest, and all owners, assignees, and occupants of the property and their successors in interest. Failure to comply with any of the conditions imposed in the approval of the tentative parcel map may result in the institution of revocation procedures.

Washoe County reserves the right to review and revise the conditions of approval related to this tentative subdivision map should it be determined that a subsequent license or permit issued by Washoe County violates the intent of this approval.

For the purpose of conditions imposed by Washoe County, "may" is permissive and "shall" or "must" is mandatory.

Conditions of approval are usually complied with at different stages of the proposed project. Those stages are typically:

- Prior to recordation of a final map.
- Prior to obtaining a final inspection and/or a certificate of occupancy.
- Prior to the issuance of a business license or other permits/licenses.
- Some "conditions of approval" are referred to as "operational conditions." These conditions must be continually complied with for the life of the project.

The Washoe County Commission oversees many of the reviewing agencies/departments with the exception of the following agencies.

• The DISTRICT BOARD OF HEALTH, through the Washoe County Health District, has jurisdiction over all public health matters in the Health District. Any conditions set by the Health District must be appealed to the District Board of Health.

• The REGIONAL TRANSPORTATION COMMISSION (RTC) is directed and governed by its own Board. Conditions recommended by the RTC may be required, at the discretion of Washoe County.

STANDARD CONSIDERATIONS FOR SUBDIVISIONS Nevada Revised Statutes 278.349

Pursuant to NRS 278.349, when contemplating action on a tentative subdivision map, the governing body, or the planning commission if it is authorized to take final action on a tentative map, shall consider:

- (a) Environmental and health laws and regulations concerning water and air pollution, the disposal of solid waste, facilities to supply water, community or public sewage disposal and, where applicable, individual systems for sewage disposal;
- (b) The availability of water which meets applicable health standards and is sufficient for the reasonably foreseeable needs of the subdivision;
- (c) The availability and accessibility of utilities;
- (d) The availability and accessibility of public services such as schools, police and fire protection, transportation, recreation and parks;
- (e) Conformity with the zoning ordinances and master plan, except that if any existing zoning ordinance is inconsistent with the master plan, the zoning ordinance takes precedence;
- (f) General conformity with the governing body's master plan of streets and highways;
- (g) The effect of the proposed subdivision on existing public streets and the need for new streets and highways to serve the subdivision;
- (h) Physical characteristics of the land such as floodplain, slope and soil;
- (i) The recommendations and comments of those entities reviewing the tentative map pursuant to NRS 278.330 and 278.335; and
- (j) The availability and accessibility of fire protection, including, but not limited to, the availability and accessibility of water and services for the prevention and containment of fires, including fires in wild lands.

FOLLOWING ARE CONDITIONS OF APPROVAL REQUIRED BY THE REVIEWING AGENCIES. EACH CONDITION MUST BE MET TO THE SATISFACTION OF THE ISSUING AGENCY.

Washoe County Planning and Building Division

1. The following conditions are requirements of the Planning and Building Division, which shall be responsible for determining compliance with these conditions.

Contact: Julee Olander, Planner, 775.328.3627, jolander@washoecounty.us

- a. The applicant shall demonstrate substantial conformance to the plans approved as part of this tentative subdivision map.
- b. The subdivision shall be in substantial conformance with the provisions of Washoe County Development Code Article 604, Design Requirements, and Article 608, Tentative Subdivision Maps.
- c. Final maps and final construction drawings shall comply with all applicable statutes, ordinances, rules, regulations and policies in effect at the time of submittal of the tentative

- map or, if requested by the developer and approved by the applicable agency, those in effect at the time of approval of the final map.
- d. In accordance with NRS 278.360, the sub-divider shall present to Washoe County a final map, prepared in accordance with the tentative map, for the entire area for which a tentative map has been approved, or one of a series of final maps, each covering a portion of the approved tentative map, within four years after the date of approval of the tentative map or within one year of the date of approval for subsequent final maps. On subsequent final maps, that date may be extended by two years if the extension request is received prior to the expiration date.
- e. Final maps shall be in substantial compliance with all plans and documents submitted with and made part of this tentative map request, as may be amended by action of the final approving authority.
- f. All final maps shall contain the applicable portions of the following jurat:

THE TENTATIVE MAP FOR TM case number for map name WAS APPROVED BY THE WASHOE COUNTY PLANNING COMMISSION ON DATE.

THIS FINAL MAP, MAP NAME AND UNIT/PHASE #, MEETS ALL APPLICABLE STATUTES, ORDINANCES AND CODE PROVISIONS, IS IN SUBSTANTIAL CONFORMANCE WITH THE TENTATIVE MAP, AND ALL CONDITIONS HAVE BEEN MET.

[Omit the following paragraph if this is the first and last (only) final map.]

THE NEXT FINAL MAP FOR <TM CASE NUMBER> MUST BE APPROVED AND ACCEPTED FOR RECORDATION BY THE PLANNING AND BUILDING DIRECTOR ON OR BEFORE THE EXPIRATION DATE, THE _____ DAY OF ______, 20_____, OR AN EXTENSION OF TIME FOR THE TENTATIVE MAP MUST BE APPROVED BY THE WASHOE COUNTY PLANNING COMMISSION ON OR BEFORE SAID DATE.

THIS FINAL MAP IS APPROVED AND ACCEPTED FOR RECORDATION THIS ____ DAY OF ____, 20__ BY THE PLANNING AND BUILDING DIRECTOR. THE OFFER OF DEDICATION FOR STREETS, SEWERS, ETC. IS REJECTED AT THIS TIME, BUT WILL REMAIN OPEN IN ACCORDANCE WITH NRS CHAPTER 278.

MOJRA HAUENSTEIN, DIRECTOR PLANNING AND BUILDING

Jurat for ALL SUBSEQUENT FINAL MAPS

THE TENTATIVE MAP for <TM CASE NUMBER> APPROVED <denied> BY THE WASHOE COUNTY PLANNING COMMISSION ON <date>. [If the TM had been appealed to the BCC --- Add:] THE WASHOE COUNTY COMMISSION APPROVED THE TENTATIVE MAP ON APPEAL ON <date>.

THE FIRST FINAL MAP FOR THIS TENTATIVE MAP WAS APPROVED AND ACCEPTED FOR RECORDATION ON date of Planning and Building Director's signature on first final map. [Omit the following if second map.] THE MOST RECENTLY RECORDED FINAL MAP, subdivision name and prior unit/phase #> FOR THIS TENTATIVE MAP WAS APPROVED AND ACCEPTED FOR RECORDATION ON date of Planning and Building Director's signature on most recent final map [If an extension has been granted after that date — add the following]: A TWO YEAR EXTENSION OF TIME FOR THE TENTATIVE MAP WAS APPROVED BY THE WASHOE COUNTY PLANNING COMMISSION ON date of last Planning Commission action to extend the tentative map.

THIS FINAL MAP, <subdivision name and unit/phase #>, MEETS ALL APPLICABLE STATUTES, ORDINANCES AND CODE PROVISIONS; IS IN SUBSTANTIAL CONFORMANCE WITH THE TENTATIVE MAP; AND ALL CONDITIONS HAVE BEEN MET.

[Omit the following paragraph if this is the last final map.]

THE NEXT FINAL MAP FOR <TM CASE NUMBER> MUST BE APPROVED AND ACCEPTED FOR RECORDATION BY THE PLANNING AND BUILDING DIRECTOR ON OR BEFORE THE EXPIRATION DATE, THE _____ DAY OF ______, 20_____, <add two years to the current expiration date unless that date is more than two years away> OR AN EXTENSION OF TIME FOR THE TENTATIVE MAP MUST BE APPROVED BY THE WASHOE COUNTY PLANNING COMMISSION ON OR BEFORE SAID DATE.

<Insert Merger and Re-subdivision option as applicable>

THIS FINAL MAP IS APPROVED AND ACCEPTED FOR RECORDATION THIS ____ DAY OF ____, 20___ BY THE WASHOE COUNTY PLANNING AND BUILDING DIRECTOR. THE OFFER OF DEDICATION FOR <streets, sewers> IS REJECTED AT THIS TIME, BUT WILL REMAIN OPEN IN ACCORDANCE WITH NRS CHAPTER 278.

MOJRA HAUENSTEIN, DIRECTOR,
PLANNING AND BUILDING DIVISION

g. A note shall be placed on all grading plans and construction drawings stating:

NOTE

Should any cairn or grave of a Native American be discovered during site development, work shall temporarily be halted at the specific site and the Sheriff's Office as well as the State Historic Preservation Office of the Department of Conservation and Natural Resources shall be immediately notified per NRS 383.170.

h. The final map shall designate faults that have been active during the Holocene epoch of geological time, and the final map shall contain the following note:

NOTE

No habitable structures shall be located on a fault that has been active during the Holocene epoch of geological time.

- i. The developer shall be required to participate in any applicable General Improvement District or Special Assessment District formed by Washoe County.
- j. The developer shall provide written approval from the U.S. Postal Service concerning the installation and type of mail delivery facilities. The system, other than individual mailboxes, must be shown on the project construction plans and installed as part of the on-site improvements.
- k. The developer and all successors shall direct any potential purchaser of the site to meet with the Planning and Building Division to review conditions of approval prior to the final sale of the site. Any subsequent purchasers of the site shall notify the Planning and Building Division of the name, address, telephone number and contact person of the new purchaser within thirty (30) days of the final sale.
- I. The minimum side yard setback for all dwellings within this subdivision shall be eight feet, the minimum front and rear yard setbacks shall be twenty feet, with the exception of the approved town homes which shall be located within a ±1,102 square-foot pad. Compliance with this condition shall be determined by the Department of Community Services during building permit review.
- m. Construction hours shall be limited to 7AM to 6PM, Monday through Saturday only. Machinery and construction vehicles shall not be started, or arrive on site, prior to 7AM, with the exception of concrete pours. Interior finish work, within enclosed structures may proceed at all hours, provided that there are no noise emissions audible at any subdivision property line, developed with a residence. Compliance with this condition shall be determined by the Department of Community Services.
- Lots adjacent to Pagni Lane shall match the size of adjacent parcels to the north (1 acre minimum). Compliance with this condition shall be determined by the Department of Community Services.
- o. Conditions, covenants, and restrictions (CC&Rs), including any supplemental CC&Rs, shall be submitted to Planning and Building staff for review and subsequent forwarding to the District Attorney for review and approval. The final CC&Rs shall be signed and notarized by the owner(s) and submitted to Planning and Building with the recordation fee prior to the recordation of the final map. The CC&Rs shall require all phases and units of the subdivision approved under this tentative map to be subject to the same CC&Rs with the exception that individual developments may have additional specific CC&R's. Washoe County shall be made a party to the applicable provisions of the CC&Rs to the satisfaction of the District Attorney's Office. Said CC&Rs shall specifically address the potential for liens against the properties and the individual property owners' responsibilities for the funding of maintenance, replacement, and perpetuation of the following items, at a minimum:
 - 1. Maintenance of public access easements, common areas, and common open spaces. Provisions shall be made to monitor and maintain, for a period of three (3) years regardless of ownership, a maintenance plan for the common open space area. The maintenance plan for the common open space area shall, as a minimum, address the following:
 - a. Vegetation management;
 - b. Watershed management;

- c. Debris and litter removal:
- d. Fire access and suppression; and
- e. Maintenance of public access and/or maintenance of limitations to public access.
- 2. All drainage facilities and roadways not maintained by Washoe County shall be privately maintained and perpetually funded by the homeowner's association.
- 3. All open space identified as common area on the final map shall be privately maintained and perpetually funded by the homeowner's association. The deed to the open space and common area shall reflect perpetual dedication for that purpose. The maintenance of the common areas and related improvements shall be addressed in the CC&Rs to the satisfaction of the District Attorney's Office.
- 4. The project and adjacent to undeveloped land shall maintain a fire fuel break of a minimum 30 feet in width until such time as the adjacent land is developed.
- 5. Locating habitable structures on potentially active (Holocene) fault lines, whether noted on the recorded map or disclosed during site preparation, is prohibited.
- 6. All outdoor lighting on buildings and streets within the subdivision shall be down-shielded.
- 7. No motorized vehicles shall be allowed on the platted common area with the exception of vehicles required to perform maintenance work and/or emergency vehicles.
- 8. Washoe County will not assume responsibility for maintenance of the private street system of the development nor will Washoe County accept the streets for dedication to Washoe County unless the streets meet those Washoe County standards in effect at the time of offer for dedication.
- 9. Mandatory solid waste collection.
- 10. Fence material (if any), height, and location limitations, and re-fencing standards. Replacement fence must be compatible in materials, finish and location of existing fence.
- 11. Overflight of aircraft by the District Health Department for Vector Control activities.
- 12. Problems associated with insects breeding in wetlands.
- 13. Maintenance of detention basins, open drainage ways and diversion channels to District Health Vector Control Standards.
- p. The trail system and the ±440 acres of common open space shown on the tentative map shall be shown as "Common Open Space" and, as offered in the public hearing of the project by the owner's representative, offered for dedication as Open Space (OS) in perpetuity to Washoe County. The deed shall be presented with the CC&Rs for review by the Planning and Building Division staff and the District Attorney.
- q. The applicant shall install signage prohibiting motorized vehicle access at the entrance to all open space offered for dedication to Washoe County areas, and at all trail access points, signage shall be included in the construction drawings. Compliance with this condition shall be determined by the Department of Community Services prior to the approval of a final map.
- r. A certification letter or series of letters by a landscape architect registered in the State of Nevada shall be submitted to the Department of Community Services. The letter(s) shall certify that all applicable landscaping provisions of Articles 408, 410 and 412 of the

Development Code have been met. Any landscaping plans and the letter shall be wetstamped. The letter shall indicate any provisions of the code that the Director of Planning and Building has waived.

- s. Prior to any ground disturbing activity or finalization of a final map, the developer shall submit a landscaping/architectural design plan to the Department of Community Services for review and approval by the Design Review Committee. Said plan shall address, but not be limited to:
 - type and color of building materials,
 - general architectural design of proposed dwellings,
 - fencing,
 - landscaping material (if plant material: type, size at time of planting, maturation size at full growth, period of time between planting and full growth),
 - common area landscaping location,
 - entry landscaping,
 - landscaping irrigation system,
 - entry signage,
 - common area signage,
 - financial assurances that landscaping will be planted and maintained,
 - neo-traditional design elements,
 - town home design, including roof design, parking garage configuration, and exterior building design and articulation,
 - playground/park design and amenities.
- t. The applicant shall submit plans for the neo-traditional portion of the project that include the use of rock or brick elements in the construction of each home, no front yard fencing, garages set back at least half of the depth of the house from the front of the homes or detached in the rear yard, a landscaped strip, with trees between the back of the curb and the sidewalk, a variety of driveway types and materials such as split (Pasadena) driveways, the use of paving stones and bricks, as well as traditional concrete driveways. Each home within this area shall incorporate at least three of the design elements listed above. This provision shall be included in the CC&Rs for the neo- traditional portion of the subdivision.
- u. Access to the proposed trail system shall be provided to the Sunrise Estates subdivision near the intersection of Pagni Lane and Connie Way. Compliance with this condition shall be determined by the Director of Planning and Building.
- v. All retaining walls and all cuts into stable rock material that do not require stabilization by means of retaining walls shall be treated with "Permeon" simulated desert varnish or an equivalent rock stain product to ensure that all newly exposed rock surfaces and all rockery walls match the color of the surrounding hillside as closely as practicable. Final construction drawings shall include a note indicating compliance with this condition. Compliance with this condition shall be determined by the Department of Community Services prior to the final inspection of the grading and rockery walls by the Planning and Building Division.

w. Financial assurances for completion of all landscaping, and improvement of all pedestrian/equestrian paths shall be included in the Subdivision Improvement Agreement. Compliance with this condition shall be determined by the Department of Community Services prior to the approval of a final map.

Washoe County Engineering and Capital Projects

2. The following conditions are requirements of the Engineering and Capital Projects, which shall be responsible for determining compliance with these conditions.

Contact: Leo Vesely, P.E. 775.328.2041, Iveseley@washoecounty.us

- a. Prior to acceptance of public improvements and release of any financial assurances, the developer shall furnish to the water and sewer provider(s) and Engineering Division a complete set of reproducible as-built construction drawings prepared by a civil engineer registered in the State of Nevada.
- b. Any existing easements or utilities that conflict with the development shall be relocated, quitclaimed, and/or abandoned, as appropriate.
- c. Any easement documents recorded for the project shall include an exhibit map that shows the location and limits of the easement in relationship to the project.
- d. All existing overhead utility lines shall be placed underground, except electric transmission lines greater than 100 kilovolts, which can remain above ground.
- e. A complete set of construction improvement drawings, including an onsite grading plan, shall be submitted to the County Engineer for approval prior to finalization of any portion of the tentative map. Grading shall comply with best management practices (BMPs) and shall include detailed plans for grading and drainage for lots, project roadways, erosion control (including BMP locations and installation details), slope stabilization and mosquito abatement. A conceptual grading and drainage scheme shall be indicated for each lot on the grading plan. If drainage from .one lot to another is proposed, then appropriate drainage easements shall be provided. Disposal of any excavated material onsite shall be indicated on the grading plans.
- f. Prior to ground-disturbing activity, a proposed Construction Traffic Haul Route Plan shall be submitted to the Engineering Division for review and approval. Any existing or proposed roads that will be used as construction haul routes and are not designated truck routes must be evaluated by a geotechnical study to determine the existing structural section and its load capacity. If the pavement section is inadequate to support the proposed construction loadings, the roadway must be redesigned or reconstructed as needed to provide a 20-year design life in accordance with the AASHTO Interim Guide for Flexible Pavement.
- g. A 10 foot Public Utilities Easement and a 10 foot easement for traffic control signage and plowed snow storage shall be granted adjacent to all street rights-of-way.
- h. Prior to recordation of the affected final map, an ASTM E1527-13 Phase I Environmental Site Assessment shall be submitted for all parcels or right-of-way dedicated to Washoe County.
- i. A design level geotechnical investigation with fault study shall be provided with the submittal of each final map.

DRAINAGE (COUNTY CODE 110.416, 110.420, and 110.421)

Contact Information: Leo Vesely, P.E. (775) 328-2041

j. The conditional approval of this tentative map shall not be construed as final approval of the drainage facilities shown on the tentative map. Final approval of the drainage facilities

- will occur during the final map review and will be based upon the final hydrology report. The referenced previous drainage reports are not accepted at this time.
- k. Prior to finalization of the first final map, a master hydrology/hydraulic report and a master storm drainage plan shall be submitted to the County Engineer for approval.
- I. Prior to finalization of any portion of the tentative map, a final, detailed hydrology/hydraulic report for that unit shall be submitted to the County Engineer. All storm drainage improvements necessary to serve the project shall be designed and constructed to County standards and specifications and/or financial assurances in an appropriate form and amount shall be provided.
- m. Standard reinforced concrete headwalls or other approved alternatives shall be placed on the inlet and outlet of all drainage structures, and grouted rock riprap shall be used to prevent erosion at the inlets and outlets of all culverts to the satisfaction of the Engineering Division.
- n. The developer shall provide pretreatment for petrochemicals and silt for all storm drainage leaving the site to the satisfaction of the Engineering Division.
- o. The Truckee Meadows Regional Stormwater Quality Management Program Construction Permit Submittal Checklist and Inspection Fee shall be submitted with each final map.
- p. In medians with irrigated landscaping adjacent to the curb, a sub-drain system shall be installed a minimum of one foot behind the back face of curb to intercept drainage from the landscaping. The system shall be tied to the storm drain system or an acceptable alternative drainage system.
- q. Drainage swales that drain more than two lots are not allowed to flow over the curb into the street; these flows shall be intercepted by an acceptable storm drain inlet and routed into the storm drain system.
- r. A note on the final map shall indicate that all drainage facilities not maintained by Washoe County shall be privately maintained and perpetually funded by a homeowner's association. As an alternative to a homeowner's association, the developer may request the establishment of a County Utility Service Area under which fees would be paid for maintenance of the proposed storm drainage detention facility. The fee amount will be based on the additional service above that normally provided by the County to maintain new stormwater facilities dedicated by the developer (i.e., curb and gutter, drop inlets and piping). The County Engineer shall determine compliance with this condition. The maintenance and funding of these drainage facilities shall also be addressed in the CC&Rs to the satisfaction of the District Attorney's Office.
- s. The maximum permissible flow velocity (that which does not cause scour) shall be determined for all proposed channels and open ditches. The determination shall be based on a geotechnical analysis of the channel soil, proposed channel lining and channel cross accordance with acceptable enaineerina section. and it shall be in publications/calculations. Appropriate linings shall be provided for all proposed channels and open ditches such that the 100-year flows do not exceed the maximum permissible flow velocity.
- t. All slopes steeper than 3:1 shall be mechanically stabilized to control erosion. As an alternative to riprap, an engineered solution (geofabric, etc.) may be acceptable.
- u. A note on all affected final maps shall state that the owner, buyers, assigns or interest holders of any lots hereon hereby agree that all existing irrigation flows crossing these parcels shall be perpetuated. Any legal rights to water from the ditches crossing this property shall be honored and the right of access for maintenance and operation will not be denied to valid holders of those rights.

- v. Maintenance access and drainage easements shall be provided for all existing and proposed drainage facilities.
- w. Drainage easements shall be provided across individual lots on the official map for all storm runoff that crosses more than one lot.
- x. Common Area drainage onto residential lots shall be intercepted and routed to appropriate storm drainage facilities.
- y. Maintenance access and drainage easements shall be provided for all existing and proposed drainage facilities. All drainage facilities located within Common Area shall be constructed with an adjoining minimum 12' wide gravel access road. Maintenance access road shall be provided to the bottom of proposed detention basins as well as over County owned and maintained storm drainage facilities.

TRAFFIC AND ROADWAY (COUNTY CODE 110.436)

Contact Information: Leo Vesely, (775) 328-2041 or Mitch Fink, (775) 328-2050

- z. All roadway improvements necessary to serve the project shall be designed and constructed to County standards and specifications and/or financial assurances in an appropriate form and amount shall be provided.
- aa. Street names shall be reviewed and approved by the Regional Street Naming Coordinator.
- bb. Proposed landscaping and/or fencing along street rights-of-way and within median islands shall be designed to meet American Association of State Highway and Transportation Officials (AASHTO) sight distances and safety guidelines. No tree shall overhang the curb line of any public street.
- cc. A note on each affected final map shall state that no direct access from individual lots shall be allowed onto U.S. Highway 395. The County Engineer shall determine compliance with this condition. This note shall also be included in the CC&Rs to the satisfaction of the District Attorney's Office.
- dd. For any utilities placed in existing County streets, the streets shall be repaired to the satisfaction of the County Engineer. At a minimum, this will require full depth removal and replacement of asphalt for half the street width, or replacement with a 2" asphalt overlay for half the street width. Type II slurry seal is required for the entire street width with either option. Full width street improvements may be required if the proposed utility location is too close to the centerline of the existing street.
- ee. Streetlights shall be constructed to Washoe County standards at locations to be determined at the final design stage.
- ff. AASHTO clear zones shall be determined for all streets adjacent to retaining walls or slopes steeper than 3:1. If a recoverable or traversable clear zone cannot be provided, an analysis to determine if barriers are warranted shall be submitted for approval.
- gg. All retaining walls that are adjacent to, provide support for or retain soil from the County right-of-way shall be constructed of reinforced masonry block or reinforced concrete and designed by an engineer licensed in the State of Nevada.
- hh. No retaining walls that retain soil from the County right-of-way or private right-of-way shall be located within a plowed snow storage easement.
- ii. The portion of the project that contains the government tract lots shall be reconfigured to discourage through traffic between the northern and southern divisions of the project.
- jj. The government patent access and utility easements with in the government tract lots shall be abandoned via the Washoe County abandonment process prior to recording a final map in any area containing the government lots.

- kk. With the first unit, a detailed traffic report shall be prepared by a registered engineer and shall address traffic flow through adjacent neighborhoods, traffic flow to schools, acceleration/deceleration lanes, storage lanes, and access control.
- II. Streets with an ADT of 2,000 or more shall be constructed to collector standards and shall not have residential driveway access. If circular driveways are used, the County Engineer may allow some lots to have residential driveway access in areas where the ADT exceeds 2,000.
- mm. The subdivision streets will be evaluated by Washoe County to determine if traffic calming is warranted. The spacing and type of traffic calming devices shall be determined at the time of final design.
- nn. Prior to the submittal of a final map, which includes Monkeyflower Drive, a traffic study shall be performed to determine if Monkeyflower Drive shall be constructed as a collector street or as a local residential street.
- oo. In accordance with the 2040 Regional Transportation Plan the paved portion of U.S. 395 which fronts the project shall be widened where necessary within NDOT right-of-way to produce a five-foot-wide attached bike lane, excluding signage and bike lane symbols, subject to NDOT approval and acceptance. The applicant shall dedicate additional right-of-way if necessary.
- pp. Twenty-foot-wide driveway access easements shall be granted to parcels 046-090-27 and 046-090-22 to allow for the development of uses permitted in the General Rural (GR) land use designation.
- qq. The intersections of Eastlake Boulevard and U.S. 395 and Pagni Lane and US 395 will be evaluated and the appropriate traffic mitigation device will be installed by the developer, with approval of NDOT. The installations will occur when the intersections meets warrants or are approved by NDOT, whichever event occurs first, if final maps remain to be recorded on the Sierra Reflections tentative map.
- rr. The High T intersection improvements at Pagni Lane and US 395 shall be completed prior to the opening of traffic onto St. James Parkway.
- ss. Sidewalks shall be constructed on both sides of the street and shall meet ADA requirements.
- tt. A 20' minimum setback is required between the back of the sidewalk and the front of the garage.

3. Washoe County Engineering Division – Utilities (County Code 422 & Sewer Ordinance)

The following utilities conditions are requirements of the Washoe County Engineering Division, which shall be responsible for determining compliance with these conditions.

Contact Information: Tim Simpson, P.E. (775) 954-4648

- a. The applicant shall conform to all conditions imposed by intergovernmental agreements required to provide sewer service to the subject project, and, if required, be a party to any such agreements.
- b. All fees shall be paid in accordance with all applicable ordinances adopted by Washoe County's Board of County Commissioners prior to the approval of each final map.
- c. Improvement plans shall be submitted and approved by the Engineering Division prior to approval of the final map. The design plans shall be in compliance with Washoe County Design Standards and be designed by a Professional Engineer licensed to practice in the State of Nevada.

- d. The applicant shall submit an electronic copy of the street and lot layout for each final map at initial submittal time. The files must be in a format acceptable to Washoe County.
- e. The applicant shall construct and/or provide the financial assurance for the construction of any on-site and off-site sanitary sewer collection systems prior to signature on each final map. The financial assurance must be in a form and amount acceptable to the Engineering Division.
- f. Approved improvement plans shall be used for the construction of on-site and off-site sanitary sewer collection system. The applicant shall be responsible to pay necessary inspection costs related to installation of the sanitary sewer.
- g. The sanitary sewer collection system must be offered for dedication to Washoe County along with the recordation of each final map.
- h. Easements and real property for all sanitary sewer collection systems and appurtenances shall be in accordance with Washoe County Design Standards and offered for dedication to Washoe County along with the recordation of each final map.
- i. Prior to the review of improvement plans, applicant shall submit an engineering analysis justifying the necessity of a sewer lift station as opposed to constructing gravity sewer service to the property.
- j. Any non-potable water used within this development shall require the applicant to prepare an update to the Washoe County South Truckee Meadows Effluent Management Plan and obtain any and all necessary permits with the State of Nevada.
- k. A master sanitary sewer report for the entire tentative map shall be prepared and submitted by the applicant's engineer at the time of the initial submittal for the first final map which addresses:
 - i. The estimated sewage flows generated by this project,
 - ii. Projected sewage flows from potential or existing development within tributary areas,
 - iii. The impact on capacity of existing infrastructure,
 - iv. Slope of pipe, invert elevation and rim elevation for all manholes,
 - v. Proposed collection line sizes, on-site and off-site alignment, and half-full velocities.
- I. No Certificate of Occupancy will be issued until all the sewer collection facilities necessary to serve each final map have been completed, accepted and engineer prepared as-built drawings are delivered to the utility. As-built must be professionally drafted by the owners engineer at the completion of the project and drawings must be in an electronic format acceptable to Washoe County.
- m. No permanent structures (including rockery or retaining walls, building's, etc.) shall be allowed within or upon any County maintained utility easement.
- n. A minimum 30-foot sanitary sewer and access easement shall be dedicated to Washoe County over any facilities not located in a dedicated right of way.
- o. A minimum 12-foot wide all weather sanitary sewer access road shall be constructed to facilitate access to off-site sanitary sewer manholes.

p. The applicant must adhere to the most recent development agreements for the construction of Reach 3 & 4 of the Pleasant Valley Interceptor.

Washoe County Health District

4. The following conditions are requirements of the Health District, which shall be responsible for determining compliance with these conditions. The District Board of Health has jurisdiction over all public health matters in the Health District. Any conditions set by the Health District must be appealed to the District Board of Health.

Contact: James English, 775.2610, jenglish@washoecounty.us

- a. Prior to any final grading or other civil site improvements, a complete water system plan and Water Project submittal for the referenced proposal must be submitted to Health District. The plan must show that the water system will conform to the State of Nevada Design, Construction, Operation and Maintenance Regulations for Public Water Systems, NAC Chapter 445A, and the State of Nevada Regulations Governing Review of Plans for Subdivisions, Condominiums, and Planned Unit Developments, NAC 278.400 and 278.410.
 - i. The application for a Water Project shall conform to the requirements of NAC 445A.66695.
 - ii. Two copies of complete construction plans are required for review. All plans must include an overall site plan, additional phases that will eventually be built to indicate that the water system will be looped, all proposed final grading, utilities, and improvements for the proposed application.
- b. Mass grading may proceed after approval of the Tentative Map and after a favorable review by this Health District of a grading permit application.
 - i. The final map submittal shall include a Truckee Meadows Water Authority annexation and discovery with the mass grading permit.
- c. Improvement plans for the water system may be constructed prior to final map submittal only after Water Project approval by this Health District.
 - i. For improvement plans approved prior to final map submittal, the Developer shall provide certification by the Professional Engineer of record that the improvement plans were not altered subsequent to final map submittal.
 - ii. Any changes to previously approved improvement plans made prior to final map submittal shall be resubmitted to this Health District for approval per NAC 278.290 and NAC 445A.66715.

The WCHD requires the following to be submitted with the final map application for review and approval:

- d. Construction plans for the development must be submitted to this Health District for approval. The construction drawings must conform to the State of Nevada Regulations Concerning Review of Plans for Subdivisions, Condominiums and Planned Unit Developments, and any applicable requirements of this Health District.
- e. Prior to approval of a final map for the referenced project and pursuant to NAC 278.370, the developer must have the design engineer or a third person submit to the satisfaction this Health District an inspection plan for periodic inspection of the construction of the systems for water supply and community sewerage. The inspection plan must address the following and be included with the final map submittal:
 - i. The inspection plan must indicate if an authorized agency, city or county is performing inspection of the construction of the systems for water supply and community sewerage;

- ii. The design engineer or third person shall, pursuant to the approved inspection plan, periodically certify in writing to this Health District that the improvements are being installed in accordance with the approved plans and recognized practices of the trade;
- iii. The developer must bear the cost of the inspections; and
- iv. The developer may select a third-person inspector but the selection must be approved by the Health District or local agency. A third-person inspector must be a disinterested person who is not an employee of the developer.
- f. Prior to final map approval, a "Commitment for Service" letter from the sewage purveyor committing sewer service for the entire proposed development shall be submitted to this Health District. The letter must indicate that the community facility for treatment will not be caused to exceed its capacity and the discharge permit requirements by this added service, or the facility will be expanded to provide for the added service.
- g. A copy of this letter must be included with the final map submittal.
- h. Prior to final map approval, a "Commitment for Water Service" letter from the water purveyor committing adequate water service for the entire proposed development must be submitted to this Health District.
 - i. A copy of this letter must be included with the final map submittal.
- i. The final map submittal must include a letter from Nevada Division of Environmental Protection to the Health District certifying their approval of the final map.
- j. The final map application packet must include a letter from Division of Water Resources certifying their approval of the final map.
- k. Pursuant to NAC 278.360 of the State of Nevada Regulations Governing Review of plans for Subdivision, Condominiums, and Planned Unit Developments, the development of the subdivision must be carried on in a manner which will minimize water pollution.
 - Construction plans shall clearly show how the subdivision will comply with NAC 278.360.
- I. Prior to approval of the final map, the applicant must submit to the Health District the final map fee.
- m. All grading and development activities must be in compliance with the DBOH Regulations Governing the Prevention of Vector-Borne Diseases.

Truckee Meadows Fire Protection District

5. The following conditions are requirements of the Truckee Meadows Fire Protection District, which shall be responsible for determining compliance with these conditions.

Contact: Don Coon, (775)-326-6077, dcoon@tmfpd.us

a. All final maps shall provide for all 2012 International Fire Code and the 2012 International Wildland Urban Interface Code, as amended and adopted by Washoe County and all applicable Nevada Revised Statutes requirements regarding fire flows, hydrant type, number and location, roadway widths, turnarounds, fuel break defensible space and applicable adopted ordinances of the fire protection district having jurisdiction at the time of the final map recordation.

Regional Transportation Commission (RTC)

6. The following conditions are requirements of the Regional Transportation Commission, which shall be responsible for determining compliance with these conditions.

Contact: Rebecca Kapuler, (775)-332-0174, rkapular@rtc.com

a. The applicant will be required to accommodate for bike lanes and the shared use facility according to the 2040 Regional Transportation Plan along US395/South Virginia Street.

*** End of Conditions ***

Lemons, Grundy & Eisenberg

September 12, 2019

experience · results

Attorneys at Law

6005 Plumas Street

Third Floor

Reno, NV 89519

T: 775.786.6868

F: 775.786.9716

Edward J. Lemons

David R. Grundy *

Robert L. Eisenberg

Christian L. Moore

Alice Campos Mercado

Douglas R. Brown

Todd R. Alexander

Caryn S. Tijsseling

Dane A. Littlefield

Sarah M. Molleck

* OF COUNSEL

Dave Solaro, Interim County Manager Washoe County 1001 East Ninth Street, Bldg A Reno, Nevada 89512

Re: Development Agreement for Sierra Reflections to

Provide for an Extension of Time

Our File No. 90.8011

Dear Dave:

We respectfully request that Washoe County take action to approve the attached Development Agreement to grant an extension of time on the approved Tentative Map for Sierra Reflections, Case File No. TM 06-001. Sierra Reflections consist of approximately 760 acres in Pleasant Valley and is planned for 938 residential lots. On March 18. 2008, June 14, 2010, and May 13, 2014, Washoe County and World Properties, Inc. (the Landowner) entered into agreements concerning the development of the land authorized by NRS 278.0201 and Article 814 of the Washoe County development code to provide an extension of time for the landowner to record the first final map. The attached Development Agreement would provide for one more two-year extension of time such that the first final map must be recorded by June 14, 2022.

Justification for this requested extension of time is as follows:

- 1. While the real estate market has finally improved to allow this important project to move forward with recordation of final maps and construction of homes, this large and complex project faces many issues that need to be resolved prior to commencement of work that include:
 - a. Construction of the Reach 3 and Reach 4 sanitary sewer lines through Pleasant Valley and south Meadows. – Both Reach 3 and reach 4 projects have numerous complex issues associated with them that are only now beginning to be fully understood and resolved. While Reach 3 is under design and the county plans to award a contract and start construction in early 2020, environmental, cultural resource, and engineering design issues are such that a significant delay could easily result once construction commences. The depth of the gravity flow sewer line south of Towne Drive coupled with hot water from



Dave Solaro, Interim County Manager September 12, 2019 Page 2

geothermal activity, cultural resources, and NDEP permitting issues are such that a single issue that arises during construction could cause significant delays to the project. Based on these concerns, we plan to connect to reach 3 north of Town Drive in lieu of the original planned connection at the lift station located at the south end of the nearby mobile home park at 40 Zircon Drive to eliminate a creek crossing and associated Waters of the US, enviroOnmental, and cultural resource issues. This will also require an amendment to the current approved reimbursement agreement with the county regarding surcharge payments.

In addition, Reach 4 is planned for the west side of SR 430 through Pleasant Valley. NDOT is currently working with the Regional Transportation Commission on a joint use path along the west side of the highway and NDOT has expressed concern in reviewing Reach 4 plans before the alignment is set. NDOT has strongly expressed the willingness to cooperate on the design and Row [permitting but we understand the need to set the alignment before final design commences.

- b. Completion of a Jurisdictional Determination for Steamboat Creek and Browns Creek and approval from both the Army Corp of Engineers and Environmental Protection Agency on a 4040 permit. Significant due-diligence work has been done on this issue, but the ultimate developer of the project will have the final say in permitting. It is premature to set the alignment for the high-water mark for Steamboat Creek through the project without full cooperation from the ultimate developer. We believe that said alignment will allow for a greater flow path than shown in the tentative map to improve the flood carrying ability of the channel, reduce the amount of fill required in this area, and allow more common open space area along Steamboat Creek. But until final issues were resolved with Reach 3 and Reach 4 sanitary sewer alignments and designs, it has not been possible to this point to reach agreement with a future developer.
- c. Additional geotechnical investigation to accurately determine areas with solid rock and revision to grading plans to minimize the amount of rock that must be removed by blasting to reduce impacts on area residents. Work also includes engineering to minimize cuts and fills and balance the site to avoid having to import or export material to lessen the impact to the local highway, SR 430. Similar to the JD and 404 permit issues above, it has not been to this point to reach agreement with a future developer as grading will depend on Steamboat Creek alignments and it is clear that minimizing blasting, cut and fill will all be for the betterment of the project and greatly reduce impacts on nearby residents.
- d. With the absorption of Washoe County Water Resources into the Truckee Meadows Water Authority, a new water plan must be developed to meet TMWA requirements that is compatible with TMWA facilities and systems. We have had numerous meetings with TMWA and based on those meetings recently completed a major flow test of a nearby well (10-day pumping test) to better determine the long-term ability of

Dave Solaro, Interim County Manager September 12, 2019 Page 3

the local groundwater system to accommodate the project. This work is ongoing and one additional long-term test is required to fully understand the capabilities of the local groundwater system and additional infrastructure required to meet TMWA requirements. The work we are doing will benefit the residents of this are by helping to achieve a sustainable water delivery system.

In summary, many issues remain to be resolved and the current expiration date is such that many issues will likely remain outstanding on June 14, 2020. But we are confident that granting of our request and approval and recordation of the attached development agreement will ensure the best possible project and allow development of Sierra Reflections to be the successful project that was originally envisioned for this area. Thank you for your help on this matter and please do not hesitate to contact me with any questions. We look forward to moving this project forward for the betterment of the county.

Sincerely,

Douglas R. Brown

DRB/sgd

Enclosure: Proposed Development Agreement

c: Fred Woodside Kenneth Krater

AGREEMENT

THIS AGREEMENT ("Agreement") is made by and between **WORLD PROPERTIES**, INC., a Nevada corporation (the "Landowner"), and the **COUNTY OF WASHOE**, a political subdivision of the State of Nevada, ("County").

1. **GENERAL**.

- 1.1 <u>Property</u>. The Landowner is the owner of real property located in Washoe County, Nevada consisting of approximately 760 acres in Pleasant Valley (the "Property") as more particularly described in Exhibit A, attached hereto.
- 1.2. Tentative Map. The Property has a County land use designation including General Rural, Medium Density Rural, Low Density Suburban, Medium Density Suburban, and Public/Semi Public Facilities with a total number of residential dwelling units allowed by the existing land use designations being 1,087. On May 5, 2006, the County issued its Action Order approving a tentative map application of the Landowner for the Property known as Tentative Subdivision Map Case File No. TM06-001 (Sierra Reflections) (the "Tentative Map") attached hereto as Exhibit B. The Tentative Map was a project of Regional Significance and received its final approval from the Truckee Meadows Regional Planning Commission on June 14, 2006. The development of the Property must be conducted pursuant to the provisions of the Tentative Map and the Washoe County Development Code (the "Code").
- 1.3 <u>Previous Final Maps</u>. Landowner has not recorded a final map for any portion of the project.
- 1.4 Prior Development Agreements. On March 18, 2008, June 14, 2010, and May 13, 2014 the parties entered into Agreements concerning the development of land (the "Prior Agreements") authorized by NRS 278.0201 and Article 814 of the Code. The Prior Agreements among other things provides for an extension of time for Landowner to record the first final map (the "Final Map") to June 14, 2020. The Prior Agreements are amended, restated and superseded in their entirety by this Agreement, and this Agreement constitutes an amendment to a development agreement(s) authorized by NRS 278.0205 and Section 110.814.40 of the Code. By approving this Agreement upon recommendation of the Director of Planning and Development, the Board of County Commissioners has reviewed the Prior Agreements and agreed to amend them, hereby as provided in NRS 278.0205 and Section 110.814.35 of the Code. Pursuant to Section 110.814.35 of the Code, County acknowledges notice that the terms and conditions of the Prior Agreements have been complied with, and Landowner has demonstrated its good faith compliance with the terms of the Prior Agreements.
- 1.5 Next Final Map Requirement. Pursuant to NRS 278.360(1), unless the parties have entered into this agreement concerning the development of land authorized by NRS 278.0201, the Landowner must cause a final map (the "Final Map") to be submitted prior to the expiration of the current recorded Development Agreement by June 14, 2020.
- 1.6 <u>Circumstances Requiring an Extension of Time and Benefit to the County.</u>
 Additional time is requested to work through several issues related to this development which benefits both the developer and County. Key issues include 1) Construction of the Reach 3 and Reach 4 sanitary sewer lines through Pleasant Valley and South Meadows that will require an

amendment to the current approved reimbursement agreement with the county regarding surcharge payments based on current proposed connection plans from Reach 4 to Reach 3 south of Towne Drive. In addition, Reach 4 is planned for the west side of SR 430 through Pleasant Valley where the Nevada Department of Transportation (NDOT) is currently working with the Regional Transportation Commission on a joint use path along the west side of the highway. NDOT has expressed concern in reviewing Reach 4 plans before the alignment is set; 2) completion of a Jurisdictional Determination for Steamboat Creek and Browns Creek and approval from both the Army Corp of Engineers and Environmental Protection Agency on a 4040 permit; 3) additional geotechnical investigation to accurately determine areas with solid rock and revision to grading plans to minimize the amount of rock that must be removed by blasting to reduce impacts on area residents. Engineering must also be completed to develop a grading plan to minimize cuts and fills and balance the site to avoid having to import or export material to lessen the impact to the local highway, SR 430; and 4) with the absorption of Washoe County Water Resources into the Truckee Meadows Water Authority, a new water plan must be developed to meet TMWA requirements that is compatible with TMWA facilities and systems.

The parties believe it is in the public interest to enter into this Agreement and provide, among other matters, additional time to design and establish phasing and financing for the infrastructure and construction of the development.

2. <u>AGREEMENT CONCERNING DEVELOPMENT OF LAND.</u>

- 2.1 <u>Compliance with NRS 278.0201 and Code</u>. This Agreement is an agreement concerning the development of land under NRS 278.0201 and Article 814 of the Code. The Landowner is the owner of fee title to the Property, and therefore has a legal interest in the Property. In compliance with NRS 278.0201(1), the following covenants, terms and conditions are set forth:
 - 2.1.1. The land which is subject to this Agreement is approximately 760 acres in Pleasant Valley, more particularly described in Exhibit A: Legal Description.
 - 2.1.2. The duration of this Agreement shall be for two (2) years from the date of signing by the Board of County Commissioners, provided that all the terms of this Agreement shall remain binding and enforceable regarding construction or development commenced, and any related permits, on any portion of the Property subject to a tentative map, a recorded final map or any use permit in existence at the time of expiration of this Agreement.

2.1.3.

This agreement shall terminate and all original conditions of approval for TM06-001 shall be in full force and effect upon recordation of the final map or the first final map in a series. Changes in federal, state or county law concerning public health, safety or welfare will apply to any final map or other permit. Final maps must then be filed in accordance with NRS 278.360.

2.1.4. The permitted uses on the Property and the density or intensity of its use, are as provided in the Tentative Map and the Code. The permitted use of the Property pursuant to the Tentative Map is a 938-lot single family dwelling development on 760 acres, which complies with the Property's land use designation.

- 2.1.5. The maximum height and size of the proposed buildings will comply with the Tentative Map.
- 2.1.6. The provisions for the dedication of any portion of the Property for public use are as provided in the Tentative Map and the Code. As part of this common open space development there is a public trail planned through the Project that will provide access to and through common areas to adjoining properties. With the approval of this Agreement, the Landowner agrees to grant to the County a non-exclusive public trail easement as generally depicted on the Tentative Map on terms and conditions mutually acceptable to the County and the Landowner specifically reserving to the Landowner the right to relocate this easement as development of the Project proceeds.
- 2.1.7. Terms and conditions relating to construction and financing of necessary public improvements and facilities are in accordance with and as provided for in the Tentative Map and the Code, and will also be in accordance with any subdivision improvement agreements for future final maps.
- 2.1.8. Phasing and deadline dates for project grading and development with information on required bonding or other acceptable guarantees of performance and completion (Article 110.610 Washoe County Development Code) for each development phase or stage will be addressed with the submittal of each final map.
- 2.1.9 The next final map, to be a minimum of five lots, shall be recorded on or before the date of expiration of this Agreement. All successive final maps, if the Landowner chooses to record in a series, must include a minimum of five lots. Unless otherwise provided herein, the deadlines for any final maps shall be governed by NRS 278.360.
- 2.1.10 Development standards for the Project are set forth in the conditions and requirements of the Tentative Map, the Board of County Commission's Action Order dated May 5, 2006 attached hereto as Exhibit B, and future final maps.
- 2.1.11 No disturbance of any kind shall occur within any sensitive or critical stream zone buffer without an approved Special Use Permit.
- 2.2 <u>Code and Changes to the Law</u>. The parties agree that changes in federal, state or county law concerning public health, safety or welfare will apply to any final map or other permit.
- 2.3 <u>Public Notice</u>. Any and all public notices required to be given in connection with this amendment to the Prior Agreements shall be given in accordance with Section 110.814.25 of the Code.
- Assumption of Risk. The Landowner acknowledges and agrees that the Landowner is proceeding voluntarily and at its own risk in entering into this Agreement and without advice, promises or guarantees of any kind from the County, other than as expressly set forth herein. The Landowner waives any claims for damages against the county that might arise out of, or relate to, a subsequent court determination that this Agreement or any provision in it is invalid and/or

Fw

unenforceable, including any claim based on NRS 278.0233(1) regarding the requirements, limitations, or conditions imposed pursuant to this Agreement.

2.5 <u>Default and Termination of Agreement.</u> This Agreement shall become null and void, in the event of noncompliance with any term or deadline set forth in this Agreement if the breaching party fails to fully cure such noncompliance after reasonable written notice and opportunity to cure, and all proceedings concerning the Tentative Map shall be terminated, provided that all the terms of this Agreement shall remain binding and enforceable regarding construction or development commenced, and any related permits, on any portion of the Property subject to a tentative map, a recorded final map or any use permit in existence at the time of termination of this Agreement.

3. <u>MISCELLANEOUS PROVISIONS.</u>

- 3.1 <u>Time is of the Essence</u>. Time is of the essence of this Agreement.
- 3.2 <u>Waivers</u>. No waiver of any breach of any covenant or provision herein contained shall be deemed a waiver of any preceding or succeeding breach thereof, or of any other covenant or provision herein contained. No extension of time for performance of any obligation or act shall be deemed an extension of time for performance of any other obligation or act except those of the waiving party, which shall be extended by a period of time equal to the period of the delay.
- 3.3 <u>Assignability of the Agreement</u>. This Agreement shall be binding upon and inure to the benefit of all future successors in interest of the Property as described in Exhibit A (Legal Description), and the successor shall assume the duties and obligations under this Agreement.
- 3.4 <u>Entire Agreement</u>. This Agreement is the final expression of, and contains the entire agreement between, the parties with respect to the subject matter hereof and supersedes all prior understandings with respect thereto.
- 3.5 <u>Governing Law.</u> The parties hereto acknowledge that this Agreement has been negotiated and entered into in the State of Nevada. The parties hereto expressly agree that this Agreement shall be governed by, interpreted under, and construed and enforced in accordance with the laws of the State of Nevada and venue for any action shall be solely in state district court for Washoe County, Nevada.
- 3.6 <u>Days of Week.</u> If any date for performance herein falls on a Saturday, Sunday or holiday, pursuant to the laws of the State, the time for such performance shall be extended to 5:00 p.m. on the next business day.
- 3.7 <u>Written Amendments</u>. Amendments to this Agreement shall be defined as changes which are not in substantial compliance with the Tentative Map and this Agreement. Amendments, if any, shall be approved as provided in NRS 278.0205. Changes hereto which are in substantial compliance with the overall Tentative Map and this Agreement may be requested by Owners and approved or denied by the Director of Community Development. The Director of Community Development shall also decide whether or not a proposed change is in substantial compliance with



the overall Tentative Map. The Owners may appeal an adverse decision by the Director of Community Development to the Board of County Commissioners by written notice filed with the Director of Community Development, if filed within twenty (20) days of receipt of the notice of the adverse decision unless an appeal to the Board of Adjustment is required to occur first. No oral statements or representations subsequent to the execution hereof by either party are binding on the other party, and neither party shall have the right to rely on such oral statements or representations.

- 3.8 <u>Future Cooperation</u>. Each party shall, at the request of the other, at any time, execute and deliver to the requesting party all such further instruments as may be reasonably necessary or appropriate in order to effectuate the purpose and intent of this Agreement.
- 3.9 <u>Third Party Beneficiary Rights</u>. This Agreement is not intended to create any third-party beneficiary rights in any person not a party hereto.
- 3.10 <u>Interpretation</u>. The parties hereto acknowledge and agree that each has been given the opportunity to review this Agreement with legal counsel independently. The parties have equal bargaining power and intend the plain meaning of the provisions herein. In the event of an ambiguity in or dispute regarding the interpretation of the Agreement, the interpretation of this Agreement shall not be resolved by any rule of interpretation providing for interpretation against the party who causes the uncertainty to exist, or against the draftsmen.
- 3.11. <u>Counterparts</u>. This instrument may be executed in two or more counterparts, which, when taken together, shall constitute one and the same instrument. Any signature page of this instrument may be detached from any counterpart without impairing the legal effect of any signatures thereon, and may be attached to another counterpart identical in form thereto, but having attached to it one or more additional signature pages.

[Signatures appear on following page]

[Signature page to Development Agreement]

IN WITNESS WHEREOF, the parties hereto have executed this Agreement as of the date above last written below.

LANDOWNER:	COUNTY:
WORLD PROPERTIES, INC., a Nevada CORPORATION	COUNTY OF WASHOE, a political subdivision of the State of Nevada, by its BOARD OF WASHOE COUNTY COMMISSIONERS
Date: 9/12/19	
Name: Frederick V Woodside	P.v.
Title: Authorized agent	By:, Chairman
	Date:
	ATTEST:
	, County Clerk

STATE OF NEVADA)	
COUNTY OF WASHOE)	
This instrument was acknowledged before Frederick D. as a Authorized of World I	me on <u>September 12</u> , 20 <u>19</u> , by Properties, Inc., a Nevada corporation.
Notary Public - State of Nevada	y Commission Expires: $17-24-23$
STATE OF NEVADA))ss. COUNTY OF WASHOE)	
This instrument was acknowledged before, as Director of Community Dev	re me on April, 2009, by velopment, County of Washoe.
	otary Public y Commission Expires:

Exhibit "A

LEGAL DESCRIPTION OF PROJECT PROPERTY

DESCRIPTION

SIERRA REFLECTIONS SUBDIVISION

A parcel of land situated within Sections 13, 14 and 23, T17N, R19E, and Section 18, T17N, R20E, MDM, Washoe County, Nevada; more particularly described as follows:

Beginning at the northwest corner of said Section 18;

thence along the north line of said Section 18, S 89°25'39" E, 330.12 feet to the terminus of Pagni Lane;

thence along said terminus, S 02°52'29" E, 36.38 feet;

thence along the south line of said Pagni Lane the following five (5) courses and distances: N 89°44'46" E, 1012.27 feet;

on the arc of a 612.12 foot radius curve to the left through a central angle of 10°13'50" a distance of 109.30 feet to a point of reverse curvature;

on the arc of a 561.11 foot radius curve to the right through a central angle of 11°03'25" a distance of 108.28 feet to a point on the said north line of Section 18;

along said north line of Section 18, S 89°25'39" E, 730,02 feet:

S 87°36'44" E, 667.25 feet to a point on the westerly line of U. S. Highway 395;

thence along said westerly line the following nine (9) courses and distances:

on the arc of a 2050.00 foot radius curve to the left from a tangent bearing S 08°32'54" E through a central angle of 05°50'57" a distance of 209.28 feet;

S 14°23'51" E, 743.62 feet;

on the arc of a 1950.00 foot radius curve to the right through a central angle of 22^b10'10" a distance of 754.51 feet;

S 19°07'09" W, 262.20 feet;

on the arc of a 1180.00 foot radius curve to the left through a central angle of 02°04'41" a distance of 42.80 feet;

N 70°50'30" W, 6.58 feet;

S 19°09'30" W, 703.91 feet;

N 89°16'28" W, 167.75 feet;

S 19°09'30" W, 472.78 feet to a point on the north-south centerline of said Section 18; thence along said north-south centerline N 00°28'08" E, 448.53 feet to the center of said Section 18;

thence along east-west centerline of said Section 18, N 89°16'28" W, 660.01 feet to the northeast corner of the NW1/4 NE1/4 SW1/4 of said Section 18:

thence along the north-south centerline of the said NE1/4 SW1/4 of said Section 18, S 00°28'08" W, 1322.21 feet to the southeast corner of the SW1/4 NE1/4 SW1/4 of said Section 18.

thence along the east-west centerline of the SW1/4 of said Section 18, N 89°09'42" W, 333.42 feet to the northeast corner of the W1/2 NW1/4 SE1/4 SW1/4 of Section 18;

thence along the east line of said W1/2 NW1/4 SE1/4 SW1/4 of Section 18, S 00°29'00" W,

217.31 feet to a point on the northwesterly line of said U. S. Highway 395;

thence along said northwesterly line the following five (5) following courses and distances:

S 73°05'49" W, 1702.62 feet to a point on the west line of said Section 18;

along said west line of Section 18, S 00°46'13" W, 156,71 feet:

S 72°39'10" W, 176.57 feet;

S 72°58'25" W through a central angle of 22°01'32" a distance of 480.52 feet; S 71°25'58" W, 529.92 feet to a point on the south line of said Section 13; thence along said south line, S 89°00'31" W, 1548.93 feet to the south one quarter corner of said Section 13: thence N 88°28'49" W, 2596.63 feet to the southwest corner of said Section 13; thence along the east line of said Section 23, S 01°20'54" W, 660.14 feet to the southeast corner of the N1/2 NE1/4 NE1/4 of said Section 23: thence along said south line of said N1/2 NE1/4 NE1/4 of Section 23, N 89°31'48" W, 1138.21 feet to a point on the easterly line of U. S. Highway 395 Freeway; thence along said easterly line the following twenty-four (24) courses and distances: N 27°25'39" E, 132.09 feet; N 18°58'21" E, 613.62 feet; N 14°53'55" E, 302.48 feet; N 27°25'39" E, 1246.72 feet; N 15°22'17" E, 294.99 feet; N 35°22'52" E, 410.04 feet; N 58°33'47" E, 134.38 feet; on the arc of a non-tangent 3789.36 foot radius curve to the right from a tangent bearing N 38°01'22" E through a central angle of 10°11'54" a distance of 674.49 feet; S 89°51'17" E, 345.00 feet: N 37°39'12" W, 270.48 feet; on the arc of a non-tangent 3838.57 foot radius curve to the right from a tangent bearing N 52°20'48" E through a central angle of 10°25'00" a distance of 697.87 feet: N 62°45'48" E, 474.02 feet; N 63°15'50" E, 650.74 feet; S 52°30'22" E, 264.13 feet; N 63°15'48" E, 86.44 feet; N 63°15'00" E, 28.39 feet; 9/18/19 N 41°48'56" E, 246.74 feet; N 63°15'48" E, 803.80 feet; N 33°56'51" E, 170.99 feet; N 71°45'55" E, 299.98 feet; N 53°09'00" E, 185.70 feet: N 31°03'47" E, 412.27 feet; N 49°19'32" W, 32.81 feet; on the arc of a non-tangent 2165.35 foot radius curve to the left from a tangent bearing N 40°40'28" E through a central angle of 11°47'07" a distance of 445.39 feet to a point on the north line of said Section 13; thence along said north line, N 89°25'57" E, 717.68 feet to the point of beginning. Containing 758.99 acres, more or less.

on the arc of a non-tangent 1250,00 foot radius curve to the left from a tangent bearing

Basis of bearings is Nevada State Plane Coordinate System, West Zone Grid, NAD83/94.

C and M Engineering 5488 Reno Corporate Drive, Suite 200B Reno, NV 89511 Exhibit "B"

Action Order

Community Services Department Planning and Building AMENDMENT OF CONDITIONS APPLICATION



Community Services Department Planning and Building 1001 E. Ninth St., Bldg. A Reno, NV 89512-2845

Telephone: 775.328.6100

XX Amendment of Conditions Development Application Submittal Requirements

Applications are accepted on the 15th of each month (if the 15th is a non-work day, the first working day after the 15th)

- 1. Fees: See Master Fee Schedule. Bring payment with your application to Community Services Department (CSD). Make check payable to Washoe County.
- 2. Development Application: A completed Washoe County Development Application form.
- 3. **Owner Affidavit:** The Owner Affidavit must be signed and notarized by all owners of the property subject to the application request.
- 4. **Proof of Property Tax Payment:** The applicant must provide a written statement from the Washoe County Treasurer's Office indicating all property taxes for the current quarter of the fiscal year on the land have been paid.
- XX 5. Application Materials: The completed Amendment of Conditions Application materials.
- N/A 6. Site Plan Specifications:
 - a. Lot size with dimensions drawn using standard engineering scales (e.g. scale 1" = 100', 1" = 200', or 1" = 500') showing all streets and ingress/egress to the property.
 - b. Show the location and configuration of all proposed buildings (with distances from the property lines and from each other), all existing buildings that will remain (with distances from the property lines and from each other), all existing buildings that will be removed, and site improvements on a base map with existing and proposed topography expressed in intervals of no more than five (5) feet.
 - c. Show the location and configuration of wells, septic systems and leach fields, overhead utilities, water and sewer lines, and all easements.
 - d. Show locations of parking, landscaping, signage and lighting.
- 7. **Application Map Specifications:** Map to be drawn using standard engineering scales (e.g. scale 1" = 100', 1" = 200', or 1" = 500') clearly depicting the area subject to the request, in relationship to the exterior property lines. All dimensions and area values shall be clearly labeled and appropriate symbols and/or line types shall be included in the map legend to depict the map intent.
- N/A 8. Building Elevations: All buildings and structures, including fences, walls, poles, and monument signs proposed for construction within the project shall be clearly depicted in vertical architectural drawings provided in accurate architectural scale. Architectural elevations of <u>all building faces</u> shall be presented.
- 9. Packets: Three (3) packets and flash drive or DVD any digital documents need to have a resolution of 300 dpi. One (1) packet must be labeled "Original" and contain a signed and notarized Owner Affidavit. Each packet shall include one (1) 8.5" x 11" reduction of any applicable site plan, development plan, and/or application map. These materials must be readable. Labeling on these reproductions should be no smaller than 8 point on the 8½ x 11" display. Large format sheets should be included in a slide pocket(s). Any specialized reports identified above shall be included as attachments or appendices and be annotated as such.

Notes: (i) Application and map submittals must comply with all specific criteria as established in the Washoe County Development Code and/or the Nevada Revised Statutes.

- (ii) Appropriate map engineering and building architectural scales are subject to the approval of Planning and Building and/or Engineering and Capital Projects.
- (iii) All oversized maps and plans must be folded to a 9" x 12" size.
- (iv) Based on the specific nature of the development request, Washoe County reserves the right to specify additional submittal packets, additional information and/or specialized studies to clarify the potential impacts and potential conditions of development to minimize or mitigate impacts resulting from the project. No application shall be processed until the information necessary to review and evaluate the proposed project is deemed complete by the Director of Planning and Building.
- N/A (v) Labels: If the assigned planner determines the abandonment will affect the access to a mobile home park, the applicant will be required to submit three (3) sets of mailing labels for every tenant residing in the mobile home park.

Washoe County Development Application

Your entire application is a public record. If you have a concern about releasing personal information, please contact Planning and Building staff at 775.328.6100.

Project Information		Staff Assigned Case No.:					
Project Name: Sierra Reflections							
Project An approved 938-unit single family residential, common open space subdivision.							
Project Address: Not assigned.	,,,,,,,,,,,,,,,,,,,,,,,,,,,,,,,,,,,,,,,						
Project Area (acres or square fe	eet): 758.99 Acres						
Project Location (with point of r	eference to major cross	streets AND area locator):					
South of Pagni Lane, West o	of Old Highway 395	(SR 430) and as far south as	Little Washoe Lake				
Assessor's Parcel No.(s):	Parcel Acreage:	Assessor's Parcel No.(s):	Parcel Acreage:				
See attached list							
Indicate any previous Wash Case No.(s). TM06-001 an	= = = =	s associated with this applica	tion:				
		additional sheets if necess	sary)				
Property Owner:		Professional Consultant:					
Name: World Properties, Inc.		Name: Krater Consulting Group, PC					
Address: 4100 Joy Lake Road		Address: 226 California Avenue					
Reno, NV	Zip: 89511	Reno, NV	Zip: 89509				
Phone: (775) 849-9070	Fax: 849-3919	Phone: 775-815-9561	Fax: 786-2702				
Email: fred.woodside@att.net		Email: ken@kraterconsultinggrou	ıp.com				
Cell: (775) 722-1499	Other:	Cell: 775-815-9561	Other:				
Contact Person: Fred Woodside)	Contact Person: Ken Krater					
Applicant/Developer:		Other Persons to be Contact	ted:				
Name: World Properties, Inc.		Name: Lemons, Grundy, & Eisenbergdy					
Address: 4100 Joy Lake Road		Address: 6005 Plumas Street, Th	nird Floor				
Reno, NV	Zip: 89511	Reno, NV	Zip: 89519				
Phone: (775) 849-9070	Fax: 849-3919	Phone: (775) 786-6868	Fax:				
Email: fred.woodside@att.net		Email: drb@lge.net					
Cell: (775) 722-1499	Other:	Cell: (775) 750-7149	Other:				
Contact Person: Fred Woodside		Contact Person: Doug Brown					
	For Office	Use Only					
Date Received:	Initial:	Planning Area:					
County Commission District:		Master Plan Designation(s):					
CAB(s):		Regulatory Zoning(s):					

Sierra Reflections

Washoe County Assessor Parcels

046-080-40 15.290 acres 046-060-45 185.180 acres 046-060-47 23.630 acres 046-060-55 54.980 acres 046-100-02 40.000 acres 046-100-03 19.446 acres 046-100-04 36.000 acres 046-100-07 146.660 acres 046-100-10 5.430 acres 046-090-01 0.800 acres 046-090-05 5.000 acres 046-090-06 5.000 acres 046-090-07 5.000 acres 046-090-08 5.000 acres 046-090-10 4.400 acres 046-090-11 5.000 acres 046-090-12 5.000 acres 046-090-13 2.960 acres 046-090-14 0.990 acres 046-090-15 0.870 acres 046-090-16 0.180 acres 046-090-17 5.000 acres 046-090-18 5.000 acres	Parcel Number	Area
046-060-47 23.630 acres 046-060-55 54.980 acres 046-100-02 40.000 acres 046-100-03 19.446 acres 046-100-04 36.000 acres 046-100-07 146.660 acres 046-100-10 5.430 acres 046-090-01 0.800 acres 046-090-02 5.000 acres 046-090-03 5.000 acres 046-090-04 5.000 acres 046-090-05 5.000 acres 046-090-06 5.000 acres 046-090-07 5.000 acres 046-090-08 5.000 acres 046-090-10 4.400 acres 046-090-11 5.000 acres 046-090-12 5.000 acres 046-090-13 2.960 acres 046-090-14 0.990 acres 046-090-15 0.870 acres 046-090-16 0.180 acres 046-090-17 5.000 acres	046-080-40	15.290 acres
046-060-55 54.980 acres 046-100-02 40.000 acres 046-100-03 19.446 acres 046-100-04 36.000 acres 046-100-07 146.660 acres 046-100-10 5.430 acres 046-090-01 0.800 acres 046-090-05 5.000 acres 046-090-06 5.000 acres 046-090-07 5.000 acres 046-090-08 5.000 acres 046-090-10 4.400 acres 046-090-11 5.000 acres 046-090-12 5.000 acres 046-090-13 2.960 acres 046-090-14 0.990 acres 046-090-15 0.870 acres 046-090-16 0.180 acres 046-090-17 5.000 acres	046-060-45	185.180 acres
046-100-02 40.000 acres 046-100-03 19.446 acres 046-100-04 36.000 acres 046-100-07 146.660 acres 046-100-10 5.430 acres 046-090-01 0.800 acres 046-090-05 5.000 acres 046-090-06 5.000 acres 046-090-07 5.000 acres 046-090-08 5.000 acres 046-090-10 4.400 acres 046-090-11 5.000 acres 046-090-12 5.000 acres 046-090-13 2.960 acres 046-090-14 0.990 acres 046-090-15 0.870 acres 046-090-16 0.180 acres 046-090-17 5.000 acres	046-060-47	23.630 acres
046-100-03 19.446 acres 046-100-04 36.000 acres 046-100-07 146.660 acres 046-100-10 5.430 acres 046-090-01 0.800 acres 046-090-05 5.000 acres 046-090-06 5.000 acres 046-090-07 5.000 acres 046-090-08 5.000 acres 046-090-10 4.400 acres 046-090-11 5.000 acres 046-090-12 5.000 acres 046-090-13 2.960 acres 046-090-14 0.990 acres 046-090-15 0.870 acres 046-090-16 0.180 acres 046-090-17 5.000 acres	046-060-55	54.980 acres
046-100-04 36.000 acres 046-100-07 146.660 acres 046-100-10 5.430 acres 046-090-01 0.800 acres 046-090-04 5.000 acres 046-090-05 5.000 acres 046-090-06 5.000 acres 046-090-07 5.000 acres 046-090-08 5.000 acres 046-090-10 4.400 acres 046-090-11 5.000 acres 046-090-12 5.000 acres 046-090-13 2.960 acres 046-090-14 0.990 acres 046-090-15 0.870 acres 046-090-16 0.180 acres 046-090-17 5.000 acres	046-100-02	40.000 acres
046-100-07 146.660 acres 046-100-10 5.430 acres 046-090-01 0.800 acres 046-090-04 5.000 acres 046-090-05 5.000 acres 046-090-06 5.000 acres 046-090-07 5.000 acres 046-090-08 5.000 acres 046-090-10 4.400 acres 046-090-11 5.000 acres 046-090-12 5.000 acres 046-090-13 2.960 acres 046-090-14 0.990 acres 046-090-15 0.870 acres 046-090-16 0.180 acres 046-090-17 5.000 acres	046-100-03	19.446 acres
046-100-10 5.430 acres 046-090-01 0.800 acres 046-090-04 5.000 acres 046-090-05 5.000 acres 046-090-06 5.000 acres 046-090-07 5.000 acres 046-090-08 5.000 acres 046-090-10 4.400 acres 046-090-11 5.000 acres 046-090-12 5.000 acres 046-090-13 2.960 acres 046-090-14 0.990 acres 046-090-15 0.870 acres 046-090-16 0.180 acres 046-090-17 5.000 acres	046-100-04	36.000 acres
046-090-01 0.800 acres 046-090-04 5.000 acres 046-090-05 5.000 acres 046-090-06 5.000 acres 046-090-07 5.000 acres 046-090-08 5.000 acres 046-090-10 4.400 acres 046-090-11 5.000 acres 046-090-12 5.000 acres 046-090-13 2.960 acres 046-090-14 0.990 acres 046-090-15 0.870 acres 046-090-16 0.180 acres 046-090-17 5.000 acres	046-100-07	146.660 acres
046-090-04 5.000 acres 046-090-05 5.000 acres 046-090-06 5.000 acres 046-090-07 5.000 acres 046-090-08 5.000 acres 046-090-09 4.400 acres 046-090-10 4.400 acres 046-090-11 5.000 acres 046-090-12 5.000 acres 046-090-13 2.960 acres 046-090-14 0.990 acres 046-090-15 0.870 acres 046-090-16 0.180 acres 046-090-17 5.000 acres	046-100-10	5.430 acres
046-090-05 5.000 acres 046-090-06 5.000 acres 046-090-07 5.000 acres 046-090-08 5.000 acres 046-090-10 4.400 acres 046-090-11 5.000 acres 046-090-12 5.000 acres 046-090-13 2.960 acres 046-090-14 0.990 acres 046-090-15 0.870 acres 046-090-16 0.180 acres 046-090-17 5.000 acres	046-090-01	0.800 acres
046-090-06 5.000 acres 046-090-07 5.000 acres 046-090-08 5.000 acres 046-090-09 4.400 acres 046-090-10 4.400 acres 046-090-11 5.000 acres 046-090-12 5.000 acres 046-090-13 2.960 acres 046-090-14 0.990 acres 046-090-15 0.870 acres 046-090-16 0.180 acres 046-090-17 5.000 acres	046-090-04	5.000 acres
046-090-07 5.000 acres 046-090-08 5.000 acres 046-090-09 4.400 acres 046-090-10 4.400 acres 046-090-11 5.000 acres 046-090-12 5.000 acres 046-090-13 2.960 acres 046-090-14 0.990 acres 046-090-15 0.870 acres 046-090-16 0.180 acres 046-090-17 5.000 acres	046-090-05	5.000 acres
046-090-08 5.000 acres 046-090-09 4.400 acres 046-090-10 4.400 acres 046-090-11 5.000 acres 046-090-12 5.000 acres 046-090-13 2.960 acres 046-090-14 0.990 acres 046-090-15 0.870 acres 046-090-16 0.180 acres 046-090-17 5.000 acres	046-090-06	5.000 acres
046-090-09 4.400 acres 046-090-10 4.400 acres 046-090-11 5.000 acres 046-090-12 5.000 acres 046-090-13 2.960 acres 046-090-14 0.990 acres 046-090-15 0.870 acres 046-090-16 0.180 acres 046-090-17 5.000 acres	046-090-07	5.000 acres
046-090-10 4.400 acres 046-090-11 5.000 acres 046-090-12 5.000 acres 046-090-13 2.960 acres 046-090-14 0.990 acres 046-090-15 0.870 acres 046-090-16 0.180 acres 046-090-17 5.000 acres	046-090-08	5.000 acres
046-090-11 5.000 acres 046-090-12 5.000 acres 046-090-13 2.960 acres 046-090-14 0.990 acres 046-090-15 0.870 acres 046-090-16 0.180 acres 046-090-17 5.000 acres	046-090-09	4.400 acres
046-090-12 5.000 acres 046-090-13 2.960 acres 046-090-14 0.990 acres 046-090-15 0.870 acres 046-090-16 0.180 acres 046-090-17 5.000 acres	046-090-10	4.400 acres
046-090-13 2.960 acres 046-090-14 0.990 acres 046-090-15 0.870 acres 046-090-16 0.180 acres 046-090-17 5.000 acres	046-090-11	5.000 acres
046-090-14 0.990 acres 046-090-15 0.870 acres 046-090-16 0.180 acres 046-090-17 5.000 acres	046-090-12	5.000 acres
046-090-15	046-090-13	2.960 acres
046-090-16	046-090-14	0.990 acres
046-090-17 5.000 acres	046-090-15	0.870 acres
3.000 46163	046-090-16	0.180 acres
046-090-18 5 000 acres	046-090-17	5.000 acres
3.000 dcres	046-090-18	5.000 acres
046-090-23 0.910 acres	046-090-23	0.910 acres
046-090-24 1.100 acres	046-090-24	1.100 acres
046-090-25 16.560 acres	046-090-25	16.560 acres
046-090-26 154.815 acres	046-090-26	154.815 acres

759.601 acres

DESCRIPTION

SIERRA REFLECTIONS SUBDIVISION

A parcel of land situated within Sections 13, 14 and 23, T17N, R19E, and Section 18, T17N, R20E, MDM, Washoe County, Nevada; more particularly described as follows:

Beginning at the northwest corner of said Section 18;

thence along the north line of said Section 18, S 89°25'39" E, 330.12 feet to the terminus of Pagni Lane;

thence along said terminus, S 02°52'29" E, 36.38 feet;

thence along the south line of said Pagni Lane the following five (5) courses and distances: N 89°44'46" E, 1012.27 feet;

on the arc of a 612.12 foot radius curve to the left through a central angle of 10°13'50" a distance of 109.30 feet to a point of reverse curvature;

on the arc of a 561.11 foot radius curve to the right through a central angle of 11°03'25" a distance of 108.28 feet to a point on the said north line of Section 18;

along said north line of Section 18, S 89°25'39" E, 730.02 feet;

S 87°36'44" E, 667.25 feet to a point on the westerly line of U. S. Highway 395:

thence along said westerly line the following nine (9) courses and distances:

on the arc of a 2050.00 foot radius curve to the left from a tangent bearing S 08°32'54" E through a central angle of 05°50'57" a distance of 209.28 feet;

S 14°23'51" E, 743.62 feet;

on the arc of a 1950.00 foot radius curve to the right through a central angle of 22^b10'10" a distance of 754.51 feet;

S 19°07'09" W, 262.20 feet;

on the arc of a 1180.00 foot radius curve to the left through a central angle of 02°04'41" a distance of 42.80 feet;

N 70°50'30" W, 6.58 feet;

S 19°09'30" W, 703.91 feet;

N 89°16'28" W, 167.75 feet;

S 19°09'30" W, 472.78 feet to a point on the north-south centerline of said Section 18;

thence along said north-south centerline N 00°28'08" E, 448.53 feet to the center of said Section 18;

thence along east-west centerline of said Section 18, N 89°16'28" W, 660.01 feet to the northeast corner of the NW1/4 NE1/4 SW1/4 of said Section 18;

thence along the north-south centerline of the said NE1/4 SW1/4 of said Section 18,

S 00°28'08" W, 1322.21 feet to the southeast corner of the SW1/4 NE1/4 SW1/4 of said Section 18;

thence along the east-west centerline of the SW1/4 of said Section 18, N 89°09'42" W, 333.42 feet to the northeast corner of the W1/2 NW1/4 SE1/4 SW1/4 of Section 18;

thence along the east line of said W1/2 NW1/4 SE1/4 SW1/4 of Section 18, S 00°29'00" W,

217.31 feet to a point on the northwesterly line of said U. S. Highway 395;

thence along said northwesterly line the following five (5) following courses and distances:

S 73°05'49" W, 1702.62 feet to a point on the west line of said Section 18;

along said west line of Section 18, S 00°46'13" W, 156,71 feet;

S 72°39'10" W, 176.57 feet;

on the arc of a non-tangent 1250,00 foot radius curve to the left from a tangent bearing S 72°58'25" W through a central angle of 22°01'32" a distance of 480.52 feet; S 71°25'58" W, 529.92 feet to a point on the south line of said Section 13; thence along said south line, S 89°00'31" W, 1548.93 feet to the south one quarter corner of said Section 13; thence N 88°28'49" W, 2596.63 feet to the southwest corner of said Section 13; thence along the east line of said Section 23, S 01°20'54" W, 660.14 feet to the southeast corner of the N1/2 NE1/4 NE1/4 of said Section 23: thence along said south line of said N1/2 NE1/4 NE1/4 of Section 23, N 89°31'48" W, 1138.21 feet to a point on the easterly line of U. S. Highway 395 Freeway; thence along said easterly line the following twenty-four (24) courses and distances: N 27°25'39" E, 132.09 feet; N 18°58'21" E, 613.62 feet; N 14°53'55" E, 302.48 feet; N 27°25'39" E, 1246.72 feet: N 15°22'17" E, 294.99 feet: N 35°22'52" E, 410.04 feet; N 58°33'47" E, 134.38 feet; on the arc of a non-tangent 3789.36 foot radius curve to the right from a tangent bearing N 38°01'22" E through a central angle of 10°11'54" a distance of 674.49 feet; S 89°51'17" E, 345.00 feet; N 37°39'12" W, 270.48 feet; on the arc of a non-tangent 3838.57 foot radius curve to the right from a tangent bearing N 52°20'48" E through a central angle of 10°25'00" a distance of 697.87 feet: N 62°45'48" E, 474.02 feet; N 63°15'50" E, 650.74 feet; S 52°30'22" E, 264.13 feet: N 63°15'48" E, 86.44 feet; N 63°15'00" E, 28.39 feet; N 41°48'56" E, 246.74 feet; N 63°15'48" E, 803.80 feet; N 33°56'51" E, 170.99 feet; N 71°45'55" E, 299.98 feet; N 53°09'00" E, 185.70 feet; N 31°03'47" E, 412.27 feet; N 49°19'32" W, 32.81 feet; on the arc of a non-tangent 2165.35 foot radius curve to the left from a tangent bearing N 40°40'28" E through a central angle of 11°47'07" a distance of 445.39 feet to a point on the north line of said Section 13; thence along said north line, N 89°25'57" E, 717.68 feet to the point of beginning. Containing 758.99 acres, more or less.

Basis of bearings is Nevada State Plane Coordinate System, West Zone Grid, NAD83/94.

C and M Engineering 5488 Reno Corporate Drive, Suite 200B Reno, NV 89511

Property Owner Affidavit

Applicant Name:	
requirements of the Washoe County Developme	al does not guarantee the application complies with all ent Code, the Washoe County Master Plan or the ng, or that the application is deemed complete and will
STATE OF NEVADA)	
COUNTY OF WASHOE)	
Frederick D. Was	orint name)
(please p	print name)
application as listed below and that the foregoing information herewith submitted are in all respects co	owner* of the property or properties involved in this statements and answers herein contained and the amplete, true, and correct to the best of my knowledge parantee can be given by members of Planning and
(A separate Affidavit must be provided by e	ach property owner named in the title report.)
Assessor Parcel Number(s):	
F	Printed Name Frederick D. Woodside Signed Frederick D. Woodside
	Signed Freduil & Wooderst
	Address 4100 Joy CAICE Rd Reno NU 89511 Sulau H. Davil
Subscribed and sworn to before me this strip day of November, 2019.	(Notary Stamp)
Notary Public in and for said county and state My commission expires: 17-24-23	SUSAN G. DAVIS Notary Public - State of Nevada Appointment Recorded in Washoe County No: 99-37796-2 - Expires July 24, 2023
*Owner refers to the following: (Please mark approp	priate box.)
☐ Owner	
☐ Corporate Officer/Partner (Provide copy of re	ecord document indicating authority to sign.)
☐ Power of Attorney (Provide copy of Power of	f Attorney.)
Owner Agent (Provide notarized letter from p	property owner giving legal authority to agent.)
☐ Property Agent (Provide copy of record docu	ument indicating authority to sign.)
☐ Letter from Government Agency with Stewar	rdship

CORPORATE RESOLUTION AND AUTHORIZATION OF CORPORATE REPRESENTATIVE OF WORLD PROPERTIES, INC.

The Board of Directors of World Properties, Inc., a Nevada corporation (the "Corporation") through its Board of Directors hereby resolves and authorizes Frederick D. Woodside to act as the authorized agent of the Corporation to execute on behalf of the Corporation any and all real estate related documents, including but not limited to execution of documents from a state or local regulatory agency for land use, entitlements or water use.


Dated Mars 4, 2019

WORLD PROPERTIES, INC., a Nevada corporation

Ghassan Al Dahlawi, Chairman and President

STATE OF NEVADA) ss. COUNTY OF WASHOE)

This instrument was acknowledged before me on March 4, 2019 by Ghassan Al Dahlawi, as Chairman and President of World Properties, Inc.



Notary Public

Proof of Property Tax Payment

Sierra Reflections – Condition Amendment



Account Detail

Collection Cart

Collec

Pay Online

No payment due for this account.

Washoe County Parcel Informati	ion	
Parcel ID	Status	Last Update
04608040	Active	11/8/2019 2:08:30 AM
Current Owner: ST JAMES'S VILLAGE INC	SITUS 0 S VIF WCTY I	RGINIA ST
4100 JOY LAKE RD RENO, NV 89511		
Taxing District 4000	Geo CI	D:
Range 19 Township 17 SubdivisionNa	Legal Description	. 22

Net Tax	Total Paid	Penalty/Fees	Interest	Balance Due
\$10.39	\$10.39	\$0.00	\$0.00	\$0.00
\$9.91	\$9.91	\$0.00	\$0.00	\$0.00
\$9.51	\$9.20	\$0.00	\$0.00	\$0.00
\$9.27	\$15.97	\$0.00	\$0.00	\$0.00
\$9.25	\$16.87	\$0.00	\$0.00	\$0.00
	\$10.39 \$9.91 \$9.51 \$9.27	\$10.39 \$10.39 \$9.91 \$9.91 \$9.51 \$9.20 \$9.27 \$15.97	\$10.39 \$10.39 \$0.00 \$9.91 \$9.91 \$0.00 \$9.51 \$9.20 \$0.00 \$9.27 \$15.97 \$0.00	\$10.39 \$10.39 \$0.00 \$0.00 \$9.91 \$9.91 \$0.00 \$0.00 \$9.51 \$9.20 \$0.00 \$0.00 \$9.27 \$15.97 \$0.00 \$0.00

Disclaimer

- ALERTS: If your real property taxes are delinquent, the search results displayed may not reflect the correct amount owing. Please contact our office for the current amount due.
- For your convenience, online payment is available on this site.
 E-check payments are accepted without a fee. However, a service fee does apply for online credit card payments.
 See Payment Information for details.



Bill Detail

Back to Account Detail

P Change of Address

Print this Page

Washoe County Parcel Information

Parcel ID

Status

04606045

Active

Last Update 11/8/2019 2:08:30

AM

Current Owner: ST JAMES'S VILLAGE INC 4100 JOY LAKE RD

RENO, NV 89511

SITUS:

0 US HIGHWAY 395 S WASHOE COUNTY NV

Taxing District 4000

Geo CD:

Legal Description

Block Range 19 SubdivisionName _UNSPECIFIED Township 17 Section 13 Lot

Installments						
Period	Due Date	Tax Year	Tax	Penalty/Fee	Interest	Total Due
INST 1	8/19/2019	2019	\$0.00	\$0.00	\$0.00	\$0.00
INST 2	10/7/2019	2019	\$0.00	\$0.00	\$0.00	\$0.00
INST 3	1/6/2020	2019	\$418.14	\$0.00	\$0.00	\$418.14
INST 4	3/2/2020	2019	\$418.14	\$0.00	\$0.00	\$418.14
		Total Due:	\$836.28	\$0.00	\$0.00	\$836.28

Tax Detail			
	Gross Tax	Credit	Net Tax
▼ State of Nevada	\$104.42	(\$16.67)	\$87.75
▼ Truckee Meadows Fire Dist	\$331.70	(\$52.95)	\$278.75
➤ Washoe County	\$854.85	(\$136.46)	\$718.39
▼ Washoe County Sc	\$699.33	(\$111.64)	\$587.69
▼ PLEASANT VALLEY WATER BASIN	\$0.86	\$0.00	\$0.86
Total Tax	\$1,991.16	(\$317.72)	\$1,673.44

Payment History						
Tax Year	Bill Number	Receipt Number	Amount Paid	Last Paid		
2019	2019130104	U19.12046	\$418.15	10/7/2019		
2019	2019130104	U19.5823	\$419.01	8/14/2019		

Pay By Check

Please make checks payable to: WASHOE COUNTY TREASURER

Mailing Address: P.O. Box 30039 Reno, NV 89520-3039

Overnight Address: 1001 E. Ninth St., Ste D140 Reno, NV 89512-2845

Change of Address

All requests for a mailing address change must be submitted in writing, including a signature (unless using the online

To submit your address change online click here

Address change requests may also be faxed to: (775) 328-3642

Bill Detail

6 Back to Account Detail

Change of Address

Print this Page

Washoe County Parcel Information

Parcel ID

Status

04606047 Active

Last Update 11/8/2019 2:08:30 AM

Current Owner:

ST JAMES'S VILLAGE INC 4100 JOY LAKE RD RENO, NV 89511

SITUS:

O UNSPECIFIED WASHOE COUNTY NV

Taxing District

4000

Geo CD:

Legal Description

Township 17 Section 14 Lot Block Range 19 SubdivisionName _UNSPECIFIED

Installments							
Period	Due Date	Tax Year	Tax	Penalty/Fee	Interest	Total Due	
INST 1	8/19/2019	2019	\$0.00	\$0.00	\$0.00	\$0.00	
		Total Due:	\$0.00	\$0.00	\$0.00	\$0.00	

Tax Detail				
		Gross Tax	Credit	Net Tax
▼ State of Nevada		\$14.06	(\$13.51)	\$0.55
▼ Truckee Meadows Fire Dist		\$44.66	(\$42.99)	\$1.67
▼ Washoe County		\$115.11	(\$110.61)	\$4.50
▼ Washoe County Sc		\$94.16	(\$90.50)	\$3.66
	Total Tax	\$267.99	(\$257.61)	\$10.38

Payment F	listory			
Tax Year	Bill Number	Receipt Number	Amount Paid	Last Paid
2019	2019130446	U19.5823	\$10.38	8/14/2019

Pay By Check

Please make checks payable to: **WASHOE COUNTY** TREASURER

Mailing Address: P.O. Box 30039 Reno, NV 89520-3039

Overnight Address: 1001 E. Ninth St., Ste D140 Reno, NV 89512-2845

Change of Address

All requests for a mailing address change must be submitted in writing, including a signature (unless using the online

To submit your address change online click here

Address change requests may also be faxed to: (775) 328-3642

Address change requests may also be mailed to: Washoe County Assessor 1001 E 9th Street Reno, NV 89512-2845

The Washoe County Treasurer's Office makes every effort to produce and publish the most current and accurate information possible. No warranties, expressed or implied, are provided for the data herein, its use, or its interpretation. If you have any questions, please contact us at (775) 328-2510 or tax@washoecounty.us

This site is best viewed using Google Chrome, Internet Explorer 11, Mozilla Firefox or Safari.

Bill Detail

Taxing District

4000

5 Back to Account Detail Change of Address Print this Page **Washoe County Parcel Information** Status Parcel ID Last Update 11/8/2019 2:08:30 04606055 Active AM **Current Owner:** SITUS: WORLD PROPERTIES INC O PAGNI LN 4100 JOY LAKE RD WCTY NV RENO, NV 89511

Geo CD:

Legal Description

Range 19 Block SubdivisionName _UNSPECIFIED Township 17 Section 13 Lot 2

Install	nents					
Period	Due Date	Tax Year	Tax	Penalty/Fee	Interest	Total Due
INST 1	8/19/2019	2019	\$0.00	\$0.00	\$0.00	\$0.00
INST 2	10/7/2019	2019	\$0.00	\$0.00	\$0.00	\$0.00
INST 3	1/6/2020	2019	\$715.87	\$0.00	\$0.00	\$715.87
INST 4	3/2/2020	2019	\$715.87	\$0.00	\$0.00	\$715.87
	7	otal Due:	\$1,431.74	\$0.00	\$0.00	\$1,431.74

Tax Detail			
	Gross Tax	Credit	Net Tax
▼ State of Nevada	\$163.57	(\$13.33)	\$150.24
▼ Truckee Meadows Fire Dist	\$519.56	(\$42.34)	\$477.22
▼ <u>Washoe County</u>	\$1,339.02	(\$109.12)	\$1,229.90
▼ Washoe County Sc	\$1,095.41	(\$89.27)	\$1,006.14
PLEASANT VALLEY WATER BASIN	\$0.86	\$0.00	\$0.86
Total Tax	\$3,118.42	(\$254.06)	\$2,864.36

Payment History						
Tax Year	Bill Number	Receipt Number	Amount Paid	Last Paid		
2019	2019170941	U19.12055	\$715.88	10/7/2019		
2019	2019170941	U19.5818	\$716.74	8/14/2019		

Pay By Check

Please make checks payable to: WASHOE COUNTY TREASURER

Mailing Address: P.O. Box 30039 Reno, NV 89520-3039

Overnight Address: 1001 E. Ninth St., Ste D140 Reno, NV 89512-2845

Change of Address

All requests for a mailing address change must be submitted in writing, including a signature (unless using the online form).

To submit your address change online <u>click here</u>

Address change requests may also be faxed to: (775) 328-3642

Bill Detail

5 Back to Account Detail

Change of Address

Print this Page

Washoe County Parcel Information

Parcel ID 04610002

Status Active

Last Update 11/8/2019 2:08:30

Current Owner: WORLD PROPERTIES INC 4100 JOY LAKE RD RENO, NV 89511

0 US HIGHWAY 395 S WASHOE COUNTY NV

Taxing District 4000

Geo CD:

SITUS:

Legal Description

Lot Block Range 19 SubdivisionName _UNSPECIFIED Township 17 Section 13

Installn	nents					
Period	Due Date	Tax Year	Tax	Penalty/Fee	Interest	Total Due
INST 1	8/19/2019	2019	\$0.00	\$0.00	\$0.00	\$0.00
		Total Due:	\$0.00	\$0.00	\$0.00	\$0.00

Tax Detail			
	Gross Tax	Credit	Net Tax
▼ State of Nevada	\$1.26	(\$0.32)	\$0.94
▼ <u>Truckee Meadows Fire Dist</u>	\$4.01	(\$1.01)	\$3.00
▼ Washoe County	\$10.33	(\$2.58)	\$7.75
♥ Washoe County Sc	\$8.46	(\$2.12)	\$6.34
Y PLEASANT VALLEY WATER BASIN	\$0.86	\$0.00	\$0.86
Total Tax	\$24.92	(\$6.03)	\$18.89

Payment History					
Tax Year	Bill Number	Receipt Number	Amount Paid	Last Paid	
2019	2019071126	U19.5818	\$18.89	8/14/2019	

Pay By Check

Please make checks payable to: WASHOE COUNTY **TREASURER**

Mailing Address: P.O. Box 30039 Reno, NV 89520-3039

Overnight Address: 1001 E. Ninth St., Ste D140 Reno, NV 89512-2845

Change of Address

All requests for a mailing address change must be submitted in writing, including a signature (unless using the online form).

To submit your address change online click here

Address change requests may also be faxed to: (775) 328-3642

Address change requests may also be mailed to: Washoe County Assessor 1001 E 9th Street Reno, NV 89512-2845

The Washoo County Treasurer's Office makes every effort to produce and publish the most current and accurate information possible. No warranties, expressed or implied, are provided for the data herein, its use, or its interpretation. If you have any questions, please contact us at (775) 328-2510 or tax@washoecounty.us

This site is best viewed using Google Chrome, Internet Explorer 11, Mozilla Firefox or Safari.

Bill Detail

5 Back to Account Detail

™ Change of Address

Print this Page

Washoe County Parcel Information Parcel ID Status Last Update 04610003 11/8/2019 2:08:30 Active AM **Current Owner:** SITUS: WORLD PROPERTIES INC O PAGNI LN 4100 JOY LAKE RD WCTY NV RENO, NV 89511 **Taxing District** Geo CD:

4000

Legal Description Range 19 Township 17 SubdivisionName _UNSPECIFIED Lot 1

Installn	nents					
Period	Due Date	Tax Year	Tax	Penalty/Fee	Interest	Total Due
INST 1	8/19/2019	2019	\$0.00	\$0.00	\$0.00	\$0.00
INST 2	10/7/2019	2019	\$0.00	\$0.00	\$0.00	\$0.00
INST 3	1/6/2020	2019	\$224.61	\$0.00	\$0.00	\$224.61
INST 4	3/2/2020	2019	\$224.61	\$0.00	\$0.00	\$224.61
0.00		Total Due:	\$449.22	\$0.00	\$0.00	\$449.22

Tax Detail				
		Gross Tax	Credit	Net Tax
▼ State of Nevada		\$57.83	(\$10.69)	\$47.14
▼ Truckee Meadows Fire Dist		\$183.71	(\$33.97)	\$149.74
▼ Washoe County		\$473.44	(\$87.56)	\$385.88
▼ Washoe County Sc		\$387.32	(\$71.62)	\$315.70
Y PLEASANT VALLEY WATER BASIN		\$0.86	\$0.00	\$0.86
	Total Tax	\$1,103.16	(\$203.84)	\$899.32

Tax Year	Bill Number	Receipt Number	Amount Paid	Last Paid
2019	2019070921	U19.12055	\$224.62	10/7/2019
2019	2019070921	U19.5818	\$225.48	8/14/2019

Pay By Check

Please make checks payable to: WASHOE COUNTY TREASURER

Mailing Address: P.O. Box 30039 Reno, NV 89520-3039

Overnight Address: 1001 E. Ninth St., Ste D140 Reno, NV 89512-2845

Change of Address

All requests for a mailing address change must be submitted in writing, including a signature (unless using the online form).

To submit your address change online click here

Address change requests may also be faxed to: (775) 328-3642

Washoe County Treasurer

Bill Detail

5 Back to Account Detail

Change of Address

Print this Page

Washoe County Parcel Information

Parcel ID

Status

04610004

Active

Last Update 11/8/2019 2:08:30

AM

Current Owner: WORLD PROPERTIES INC

4100 JOY LAKE RD RENO, NV 89511

SITUS: 160 PAGNI LN

WCTY NV

Taxing District

4000

Geo CD:

Legal Description

Block Range 20 SubdivisionName _UNSPECIFIED Township 17 Section 18 Lot

Installn	nents					
Period	Due Date	Tax Year	Tax	Penalty/Fee	Interest	Total Due
INST 1	8/19/2019	2019	\$0.00	\$0.00	\$0.00	\$0.00
INST 2	10/7/2019	2019	\$0.00	\$0.00	\$0.00	\$0.00
INST 3	1/6/2020	2019	\$245.94	\$0.00	\$0.00	\$245.94
INST 4	3/2/2020	2019	\$245.94	\$0.00	\$0.00	\$245.94
		Total Due:	\$491.88	\$0.00	\$0.00	\$491.88

Tax Detail			
	Gross Tax	Credit	Net Tax
▼ State of Nevada	\$96.02	(\$44.41)	\$51.61
▼ Truckee Meadows Fire Dist	\$305.01	(\$141.06)	\$163.95
▼ <u>Washoe County</u>	\$786.08	(\$363.54)	\$422.54
▼ Washoe County Sc	\$643.07	(\$297.40)	\$345.67
PLEASANT VALLEY WATER BASIN	\$0.86	\$0.00	\$0.86
Total Tax	\$1,831.04	(\$846.41)	\$984.63

Payment History					
Tax Year	Bill Number	Receipt Number	Amount Paid	Last Paid	
2019	2019070990	U19.12055	\$245.94	10/7/2019	
2019	2019070990	U19.5818	\$246.81	8/14/2019	

Pay By Check

Please make checks payable to: WASHOE COUNTY TREASURER

Mailing Address: P.O. Box 30039 Reno, NV 89520-3039

Overnight Address: 1001 E. Ninth St., Ste D140 Reno, NV 89512-2845

Change of Address

All requests for a mailing address change must be submitted in writing, Including a signature (unless using the online form).

To submit your address change online click here

Address change requests may also be faxed to: (775) 328-3642

Bill Detail

5 Back to Account Detail

I Change of Address

Print this Page

 Washoe County Parcel Information

 Parcel ID
 Status
 Last Update

 04610007
 Active
 11/8/2019 2:08:30 AM

 Current Owner:
 SITUS:

WORLD PROPERTIES INC 4100 JOY LAKE RD RENO, NV 89511 SITUS: 23455 US HIGHWAY 395 S WASHOE COUNTY NV

Taxing District Geo CD: 4000

Legal Description

Lot Block Range 20 SubdivisionName _UNSPECIFIED Township 17 Section 18

Installn	nents					
Period	Due Date	Tax Year	Tax	Penalty/Fee	Interest	Total Due
INST 1	8/19/2019	2019	\$0.00	\$0.00	\$0.00	\$0.00
INST 2	10/7/2019	2019	\$0.00	\$0.00	\$0.00	\$0.00
INST 3	1/6/2020	2019	\$77.08	\$0.00	\$0.00	\$77.08
INST 4	3/2/2020	2019	\$77.08	\$0.00	\$0.00	\$77.08
	•	Total Due:	\$154.16	\$0.00	\$0.00	\$154.16

Tax Detail			
	Gross Tax	Credit	Net Tax
▼ State of Nevada	\$16.45	(\$0.28)	\$16.17
▼ <u>Truckee Meadows Fire Dist</u>	\$52.26	(\$0.88)	\$51.38
▼ <u>Washoe County</u>	\$134.69	(\$2.25)	\$132.44
▼ Washoe County Sc	\$110.18	(\$1.85)	\$108.33
Y PLEASANT VALLEY WATER BASIN	\$0.86	\$0.00	\$0.86
Tota	I Tax \$314.44	(\$5.26)	\$309.18

Payment H	listory			
Tax Year	Bill Number	Receipt Number	Amount Paid	Last Paid
2019	2019071391	U19.12055	\$77.08	10/7/2019
2019	2019071391	U19.5818	\$77.94	8/14/2019

Pay By Check

Please make checks payable to: WASHOE COUNTY TREASURER

Malling Address: P.O. Box 30039 Reno, NV 89520-3039

Overnight Address: 1001 E. Ninth St., Ste D140 Reno, NV 89512-2845

Change of Address

All requests for a mailing address change must be submitted in writing, including a signature (unless using the online form).

To submit your address change online click here

Address change requests may also be faxed to: (775) 328-3642

Bill Detail

Back to Account Detail

Change of Address

Print this Page

Washoe County Parcel Information

Parcel ID

Status

04610010

Active

Last Update 11/8/2019 2:08:30 AM

Current Owner: WORLD PROPERTIES INC 4100 JOY LAKE RD

SITUS: 120 PAGNI LN

RENO, NV 89511

WCTY NV

Taxing District

Geo CD:

4000

Legal Description

Range 20 Township 17 SubdivisionName _UNSPECIFIED Section 18

Installn	nents					
Period	Due Date	Tax Year	Tax	Penalty/Fee	Interest	Total Due
INST 1	8/19/2019	2019	\$0.00	\$0.00	\$0.00	\$0.00
INST 2	10/7/2019	2019	\$0.00	\$0.00	\$0.00	\$0.00
INST 3	1/6/2020	2019	\$188.50	\$0.00	\$0.00	\$188.50
INST 4	3/2/2020	2019	\$188.49	\$0.00	\$0.00	\$188.49
	•	Total Due:	\$376.99	\$0.00	\$0.00	\$376.99

Tax Detail			
11.00	Gross Tax	Credit	Net Tax
▼ State of Nevada	\$101.56	(\$62.00)	\$39.56
▼ Truckee Meadows Fire Dist	\$322.60	(\$196.94)	\$125.66
▼ <u>Washoe County</u>	\$831.41	(\$507.56)	\$323.85
▼ Washoe County Sc	\$680.15	(\$415.23)	\$264.92
▼ PLEASANT VALLEY WATER BASIN	\$0.86	\$0.00	\$0.86
Total Tax	\$1,936.58	(\$1,181.73)	\$754.85

Payment History					
Tax Year	Bill Number	Receipt Number	Amount Paid	Last Paid	
2019	2019149559	U19.12055	\$188.50	10/7/2019	
2019	2019149559	U19.5818	\$189.36	8/14/2019	

Pay By Check

Please make checks payable to: WASHOE COUNTY TREASURER

Mailing Address: P.O. Box 30039 Reno, NV 89520-3039

Overnight Address: 1001 E. Ninth St., Ste D140 Reno, NV 89512-2845

Change of Address

All requests for a mailing address change must be submitted in writing, including a signature (unless using the online form).

To submit your address change online click here

Address change requests may also be faxed to: (775) 328-3642

Bill Detail

Back to Account Detail

Change of Address

Print this Page

Washoe County Parcel Information

Parcel ID 04609001

Status

Active

Last Update 11/8/2019 2:08:30 AM

Current Owner: RENO HIGHLANDS 4100 JOY LAKE RD RENO, NV 89511 SITUS: 0 US HIGHWAY 395 S

WASHOE COUNTY NV

Taxing District

Geo CD:

4000

Legal Description

Lot Block Range 20 SubdivisionName _UNSPECIFIED Township 17 Section 18

Installn	nents					
Period	Due Date	Tax Year	Tax	Penalty/Fee	Interest	Total Due
INST 1	8/19/2019	2019	\$0.00	\$0.00	\$0.00	\$0.00
INST 2	10/7/2019	2019	\$0.00	\$0.00	\$0.00	\$0.00
INST 3	1/6/2020	2019	\$41.90	\$0.00	\$0.00	\$41.90
INST 4	3/2/2020	2019	\$41.89	\$0.00	\$0.00	\$41.89
		Total Due:	\$83.79	\$0.00	\$0.00	\$83.79

Tax Detail				
		Gross Tax	Credit	Net Tax
▼ State of Nevada		\$35.70	(\$26.72)	\$8.98
▼ Truckee Meadows Fire Dist		\$113.40	(\$88.49)	\$24.91
▼ Washoe County		\$292.25	(\$218.71)	\$73.54
▼ Washoe County Sc		\$239.09	(\$178.93)	\$60.16
▼ PLEASANT VALLEY WATER BASIN		\$0.86	\$0.00	\$0.86
	Total Tax	\$681.30	(\$512.85)	\$168.45

Tax Year	Bill Number	Receipt Number	Amount Paid	Last Paid
2019	2019071241	U19.12100	\$41.90	10/7/2019
2019	2019071241	U19.5824	\$42.76	8/14/2019

Pay By Check

Please make checks payable to: WASHOE COUNTY TREASURER

Mailing Address: P.O. Box 30039 Reno, NV 89520-3039

Overnight Address: 1001 E. Ninth St., Ste D140 Reno, NV 89512-2845

Change of Address

All requests for a mailing address change must be submitted in writing, including a signature (unless using the online form).

To submit your address change online click here

Address change requests may also be faxed to: (775) 328-3642

Bill Detail

Back to Account Detail

Change of Address

Print this Page

Washoe County Parcel Information

Parcel ID

Status

Sec.

04609004 Active

Last Update 11/8/2019 2:08:30 AM

Current Owner:

WORLD PROPERTIES INC 4100 JOY LAKE RD RENO, NV 89511 SITUS:

0 US HIGHWAY 395 S WASHOE COUNTY NV

Taxing District

4000

Geo CD:

Legal Description

Lot Block Range 20 SubdivisionName _UNSPECIFIED Township 17 Section 18

Installments							
Period	Due Date	Tax Year	Tax	Penalty/Fee	Interest	Total Due	
INST 1	8/19/2019	2019	\$0.00	\$0.00	\$0.00	\$0.00	
INST 2	10/7/2019	2019	\$0.00	\$0.00	\$0.00	\$0.00	
INST 3	1/6/2020	2019	\$114.97	\$0.00	\$0.00	\$114.97	
INST 4	3/2/2020	2019	\$114.97	\$0.00	\$0.00	\$114.97	
		Total Due:	\$229.94	\$0.00	\$0.00	\$229.94	

Tax Detail				
		Gross Tax	Credit	Net Tax
State of Nevada		\$38.68	(\$14.55)	\$24.13
▼ Truckee Meadows Fire Dist		\$122.85	(\$46.21)	\$76.64
▼ Washoe County		\$316.63	(\$119.09)	\$197.54
▼ Washoe County Sc		\$259.01	(\$97.42)	\$161.59
▼ PLEASANT VALLEY WATER BASIN		\$0.86	\$0.00	\$0.86
	Total Tax	\$738.03	(\$277.27)	\$460.76

Payment History						
Tax Year	Bill Number	Receipt Number	Amount Paid	Last Paid		
2019	2019071357	U19.12055	\$114.98	10/7/2019		
2019	2019071357	U19.5818	\$115.84	8/14/2019		

Pay By Check

Please make checks payable to: WASHOE COUNTY TREASURER

Mailing Address: P.O. Box 30039 Reno, NV 89520-3039

Overnight Address: 1001 E. Ninth St., Ste D140 Reno, NV 89512-2845

Change of Address

All requests for a mailing address change must be submitted in writing, including a signature (unless using the online form).

To submit your address change online click here

Address change requests may also be faxed to: (775) 328-3642

Bill Detail

5 Back to Account Detail

Change of Address

Print this Page

Washoe County Parcel Information

Parcel ID

Status

04609005

Active

Last Update 11/8/2019 2:08:30

AM

Current Owner:

WORLD PROPERTIES INC 4100 JOY LAKE RD

SITUS:

0 US HIGHWAY 395 S

WASHOE COUNTY NV

RENO, NV 89511 **Taxing District**

4000

Geo CD:

Legal Description

Lot Block Range 20 SubdivisionName _UNSPECIFIED Township 17 Section 18

Installn	nents				Linguis Comme	
Period	Due Date	Tax Year	Tax	Penalty/Fee	Interest	Total Due
INST 1	8/19/2019	2019	\$0.00	\$0.00	\$0.00	\$0.00
INST 2	10/7/2019	2019	\$0.00	\$0.00	\$0.00	\$0.00
INST 3	1/6/2020	2019	\$114.97	\$0.00	\$0.00	\$114.97
INST 4	3/2/2020	2019	\$114.97	\$0.00	\$0.00	\$114.97
		Total Due:	\$229.94	\$0.00	\$0.00	\$229.94

Tax Detail			
	Gross Tax	Credit	Net Tax
▼ State of Nevada	\$38.68	(\$14.55)	\$24.13
Truckee Meadows Fire Dist	\$122.85	(\$46.21)	\$76.64
▼ Washoe County	\$316.63	(\$119.09)	\$197.54
▼ Washoe County Sc	\$259.01	(\$97.42)	\$161.59
▼ PLEASANT VALLEY WATER BASIN	\$0.86	\$0.00	\$0.86
Total Ta	× \$738.03	(\$277.27)	\$460.76

Payment History						
Tax Year	Bill Number	Receipt Number	Amount Paid	Last Paid		
2019	2019071472	U19.12055	\$114.98	10/7/2019		
2019	2019071472	U19.5818	\$115.84	8/14/2019		

Pay By Check

Please make checks payable to: WASHOE COUNTY TREASURER

Mailing Address: P.O. Box 30039 Reno, NV 89520-3039

Overnight Address: 1001 E. Ninth St., Ste D140 Reno, NV 89512-2845

Change of Address

All requests for a mailing address change must be submitted in writing, including a signature (unless using the online

To submit your address change online click here

Address change requests may also be faxed to: (775) 328-3642

Bill Detail

5 Back to Account Detail

Change of Address

Print this Page

Washoe County Parcel Information

Parcel ID

Status

04609006

Active

Last Update 11/8/2019 2:08:30 AM

Current Owner: WORLD PROPERTIES INC

4100 JOY LAKE RD

SITUS: 0 US HIGHWAY 395 S

WASHOE COUNTY NV

RENO, NV 89511

Taxing District

Geo CD:

4000

Legal Description

Lot Block Range 20 SubdivisionName _UNSPECIFIED Township 17 Section 18

Installments								
Period	Due Date	Tax Year	Tax	Penalty/Fee	Interest	Total Due		
INST 1	8/19/2019	2019	\$0.00	\$0.00	\$0.00	\$0.00		
INST 2	10/7/2019	2019	\$0.00	\$0.00	\$0.00	\$0.00		
INST 3	1/6/2020	2019	\$114.97	\$0.00	\$0.00	\$114.97		
INST 4	3/2/2020	2019	\$114.97	\$0.00	\$0.00	\$114.97		
	2 T 0 1	Total Due:	\$229.94	\$0.00	\$0.00	\$229.94		

Tax Detail			
	Gross Tax	Credit	Net Tax
▼ State of Nevada	\$38.68	(\$14.55)	\$24.13
▼ <u>Truckee Meadows Fire Dist</u>	\$122.85	(\$46.21)	\$76.64
▼ Washoe County	\$316.63	(\$119.09)	\$197.54
▼ Washoe County Sc	\$259.01	(\$97.42)	\$161.59
▼ PLEASANT VALLEY WATER BASIN	\$0.86	\$0.00	\$0.86
Total Tax	\$738.03	(\$277.27)	\$460.76

Payment History						
Tax Year	Bill Number	Receipt Number	Amount Paid	Last Paid		
2019	2019071421	U19.12055	\$114.98	10/7/2019		
2019	2019071421	U19.5818	\$115.84	8/14/2019		

Pay By Check

Please make checks payable to: WASHOE COUNTY TREASURER

Mailing Address: P.O. Box 30039 Reno, NV 89520-3039

Overnight Address: 1001 E. Ninth St., Ste D140 Reno, NV 89512-2845

Change of Address

All requests for a mailing address change must be submitted in writing, including a signature (unless using the online form).

To submit your address change online <u>click here</u>

Address change requests may also be faxed to: (775) 328-3642

Bill Detail

5 Back to Account Detail

Change of Address

Print this Page

Washoe County Parcel Information

Parcel ID 04609007

Status

Active

Last Update 11/8/2019 2:08:30

MA

Current Owner:

WORLD PROPERTIES INC 4100 JOY LAKE RD RENO, NV 89511 SITUS:

23887 US HIGHWAY 395 S

WASHOE COUNTY NV

Taxing District

4000

Geo CD:

Legal Description

Lot Block Range 20 SubdivisionName _UNSPECIFIED Township 17 Section 18

Installn	nents					
Period	Due Date	Tax Year	Tax	Penalty/Fee	Interest	Total Due
INST 1	8/19/2019	2019	\$0.00	\$0.00	\$0.00	\$0.00
INST 2	10/7/2019	2019	\$0.00	\$0.00	\$0.00	\$0.00
INST 3	1/6/2020	2019	\$114.97	\$0.00	\$0.00	\$114.97
INST 4	3/2/2020	2019	\$114.97	\$0.00	\$0.00	\$114.97
		Total Due:	\$229.94	\$0.00	\$0.00	\$229.94

Tax Detail			
	Gross Tax	Credit	Net Tax
▼ <u>State of Nevada</u>	\$38.68	(\$14.55)	\$24.13
▼ <u>Truckee Meadows Fire Dist</u>	\$122.85	(\$46.21)	\$76.64
<u>Washoe County</u>	\$316.63	(\$119.09)	\$197.54
▼ Washoe County Sc	\$259.01	(\$97.42)	\$161.59
PLEASANT VALLEY WATER BASIN	\$0.86	\$0.00	\$0.86
Total Tax	\$738.03	(\$277.27)	\$460.76

Payment History						
Tax Year	Bill Number	Receipt Number	Amount Paid	Last Paid		
2019	2019070768	U19.12055	\$114.98	10/7/2019		
2019	2019070768	U19.5818	\$115.84	8/14/2019		

Pay By Check

Please make checks payable to: WASHOE COUNTY TREASURER

Mailing Address: P.O. Box 30039 Reno, NV 89520-3039

Overnight Address: 1001 E. Ninth St., Ste D140 Reno, NV 89512-2845

Change of Address

All requests for a mailing address change must be submitted in writing, including a signature (unless using the online form).

To submit your address change online click here

Address change requests may also be faxed to: (775) 328-3642

Bill Detail

5 Back to Account Detail

Change of Address

Print this Page

Washoe County Parcel Information

Parcel ID

Status

04609008

Active

Last Update 11/8/2019 2:08:30

AM

Current Owner: WORLD PROPERTIES INC 4100 JOY LAKE RD

SITUS:

RENO, NV 89511

0 US HIGHWAY 395 S

WASHOE COUNTY NV

Taxing District

Geo CD:

4000

Legal Description

Lot Block Range 20 SubdivisionName _UNSPECIFIED Township 17 Section 18

Installments								
Period	Due Date	Tax Year	Tax	Penalty/Fee	Interest	Total Due		
INST 1	8/19/2019	2019	\$0.00	\$0.00	\$0.00	\$0.00		
INST 2	10/7/2019	2019	\$0.00	\$0.00	\$0.00	\$0.00		
INST 3	1/6/2020	2019	\$114.97	\$0.00	\$0.00	\$114.97		
INST 4	3/2/2020	2019	\$114.97	\$0.00	\$0.00	\$114.97		
	•	Total Due:	\$229.94	\$0.00	\$0.00	\$229.94		

Tax Detail			
	Gross Tax	Credit	Net Tax
▼ State of Nevada	\$38.68	(\$14.55)	\$24.13
▼ Truckee Meadows Fire Dist	\$122.85	(\$46.21)	\$76.64
<u> ▼ Washoe County</u>	\$316.63	(\$119.09)	\$197.54
▼ Washoe County Sc	\$259.01	(\$97.42)	\$161.59
▼ PLEASANT VALLEY WATER BASIN	\$0.86	\$0.00	\$0.86
Total Ta	× \$738.03	(\$277.27)	\$460.76

Payment History						
Tax Year	Bill Number	Receipt Number	Amount Paid	Last Paid		
2019	2019070653	U19.12055	\$114.98	10/7/2019		
2019	2019070653	U19.5818	\$115.84	8/14/2019		

Pay By Check

Please make checks payable to:

WASHOE COUNTY **TREASURER**

Mailing Address: P.O. Box 30039 Reno, NV 89520-3039

Overnight Address: 1001 E. Ninth St., Ste D140 Reno, NV 89512-2845

Change of Address

All requests for a mailing address change must be submitted in writing, including a signature (unless using the online form).

To submit your address change online click here

Address change requests may also be faxed to: (775) 328-3642

Bill Detail

Back to Account Detail

Change of Address

Print this Page

Washoe County Parcel Information

Parcel ID

Status

04609009

Active

Last Update 11/8/2019 2:08:30

AM

Current Owner:

WORLD PROPERTIES INC 4100 JOY LAKE RD

0 US HIGHWAY 395 S WASHOE COUNTY NV

RENO, NV 89511

Taxing District

Geo CD:

SITUS:

4000

Legal Description

Lot Block Range 20 SubdivisionName _UNSPECIFIED Township 17 Section 18

Installments								
Period	Due Date	Tax Year	Tax	Penalty/Fee	Interest	Total Due		
INST 1	8/19/2019	2019	\$0.00	\$0.00	\$0.00	\$0.00		
INST 2	10/7/2019	2019	\$0.00	\$0.00	\$0.00	\$0.00		
INST 3	1/6/2020	2019	\$114.97	\$0.00	\$0.00	\$114.97		
INST 4	3/2/2020	2019	\$114.97	\$0.00	\$0.00	\$114.97		
		Total Due:	\$229.94	\$0.00	\$0.00	\$229.94		

Tax Detail			
	Gross Tax	Credit	Net Tax
State of Nevada	\$38.68	(\$14.55)	\$24.13
<u>Truckee Meadows Fire Dist</u>	\$122.85	(\$46.21)	\$76.64
▼ Washoe County	\$316.63	(\$119.09)	\$197.54
▼ Washoe County Sc	\$259.01	(\$97.42)	\$161.59
▼ PLEASANT VALLEY WATER BASIN	\$0.86	\$0.00	\$0.86
Total Tax	\$738.03	(\$277.27)	\$460.76

	listory			
Tax Year	Bill Number	Receipt Number	Amount Paid	Last Paid
2019	2019070795	U19.12055	\$114.98	10/7/2019
2019	2019070795	U19.5818	\$115.84	8/14/2019

Pay By Check

Please make checks payable to: WASHOE COUNTY TREASURER

Mailing Address: P.O. Box 30039 Reno, NV 89520-3039

Overnight Address: 1001 E. Ninth St., Ste D140 Reno, NV 89512-2845

Change of Address

All requests for a mailing address change must be submitted in writing, including a signature (unless using the online form).

To submit your address change online click here

Address change requests may also be faxed to: (775) 328-3642

Bill Detail

5 Back to Account Detail

Change of Address

Print this Page

Washoe County Parcel Information

Parcel ID

Status

04609010

Active

Last Update

11/8/2019 2:08:30

Current Owner:

WORLD PROPERTIES INC 4100 JOY LAKE RD

RENO, NV 89511

SITUS: 0 US HIGHWAY 395 S

WASHOE COUNTY NV

Taxing District

4000

Geo CD:

Legal Description

Lot Block Range 20 SubdivisionName _UNSPECIFIED Township 17 Section 18

Installn	nents					
Period	Due Date	Tax Year	Tax	Penalty/Fee	Interest	Total Due
INST 1	8/19/2019	2019	\$0.00	\$0.00	\$0.00	\$0.00
INST 2	10/7/2019	2019	\$0.00	\$0.00	\$0.00	\$0.00
INST 3	1/6/2020	2019	\$114.97	\$0.00	\$0.00	\$114.97
INST 4	3/2/2020	2019	\$114.97	\$0.00	\$0.00	\$114.97
		Total Due:	\$229.94	\$0.00	\$0.00	\$229.94

Tax Detail				
		Gross Tax	Credit	Net Tax
▼ State of Nevada		\$38.68	(\$14.55)	\$24.13
▼ Truckee Meadows Fire Dist		\$122.85	(\$46.21)	\$76.64
▼ Washoe County		\$316.63	(\$119.09)	\$197.54
<u> Washoe County Sc</u>		\$259.01	(\$97.42)	\$161.59
▼ PLEASANT VALLEY WATER BASIN		\$0.86	\$0.00	\$0.86
	Total Tax	\$738.03	(\$277.27)	\$460.76

Payment History						
Tax Year	Bill Number	Receipt Number	Amount Paid	Last Paid		
2019	2019071251	U19.12055	\$114.98	10/7/2019		
2019	2019071251	U19.5818	\$115.84	8/14/2019		

Pay By Check

Please make checks payable to: WASHOE COUNTY **TREASURER**

Mailing Address: P.O. Box 30039 Reno, NV 89520-3039

Overnight Address: 1001 E. Ninth St., Ste D140 Reno, NV 89512-2845

Change of Address

All requests for a mailing address change must be submitted in writing, including a signature (unless using the online form).

To submit your address change online click here

Address change requests may also be faxed to: (775) 328-3642

Bill Detail

5 Back to Account Detail

Change of Address

Print this Page

Washoe County Parcel Information

Parcel ID

Status

we are the factorial plans

04609011

Active

Last Update 11/8/2019 2:08:30

AM

Current Owner: WORLD PROPERTIES INC 4100 JOY LAKE RD RENO, NV 89511 SITUS:

0 US HIGHWAY 395 S WASHOE COUNTY NV

Taxing District

4000

Geo CD:

Legal Description

Lot Block Range 20 SubdivisionName _UNSPECIFIED Township 17 Section 18

Installr	nents					
Period	Due Date	Tax Year	Tax	Penalty/Fee	Interest	Total Due
INST 1	8/19/2019	2019	\$0.00	\$0.00	\$0.00	\$0.00
INST 2	10/7/2019	2019	\$0.00	\$0.00	\$0.00	\$0.00
INST 3	1/6/2020	2019	\$114.97	\$0.00	\$0.00	\$114.97
INST 4	3/2/2020	2019	\$114.97	\$0.00	\$0.00	\$114.97
	•	Total Due:	\$229.94	\$0.00	\$0.00	\$229.94

Tax Detail			
	Gross Tax	Credit	Net Tax
▼ State of Nevada	\$38.68	(\$14.55)	\$24.13
▼ Truckee Meadows Fire Dist	\$122.85	(\$46.21)	\$76.64
▼ Washoe County	\$316.63	(\$119.09)	\$197.54
▼ Washoe County Sc	\$259.01	(\$97.42)	\$161.59
▼ PLEASANT VALLEY WATER BASIN	\$0.86	\$0.00	\$0.86
Tota	Tax \$738.03	(\$277.27)	\$460.76

Payment History						
Tax Year	Bill Number	Receipt Number	Amount Paid	Last Paid		
2019	2019071158	U19.12055	\$114.98	10/7/2019		
2019	2019071158	U19.5818	\$115.84	8/14/2019		

Pay By Check

Please make checks payable to: WASHOE COUNTY

WASHOE COUNTY TREASURER

Mailing Address: P.O. Box 30039 Reno, NV 89520-3039

Overnight Address: 1001 E. Ninth St., Ste D140 Reno, NV 89512-2845

Change of Address

All requests for a mailing address change must be submitted in writing, including a signature (unless using the online form).

To submit your address change online click here

Address change requests may also be faxed to: (775) 328-3642

Bill Detail

5 Back to Account Detail

Change of Address

Print this Page

Washoe County Parcel Information

Parcel ID

Status

2 2

04609012

Active

Last Update 11/8/2019 2:08:30

AM

Current Owner: WORLD PROPERTIES INC 4100 JOY LAKE RD SITUS:

0 US HIGHWAY 395 S WASHOE COUNTY NV

RENO, NV 89511

Taxing District

Geo CD:

4000

Legal Description

Lot Block Range 20 SubdivisionName _UNSPECIFIED Township 17 Section 18

Installn	nents	and the second				
Period	Due Date	Tax Year	Tax	Penalty/Fee	Interest	Total Due
INST 1	8/19/2019	2019	\$0.00	\$0.00	\$0.00	\$0.00
INST 2	10/7/2019	2019	\$0.00	\$0.00	\$0.00	\$0.00
INST 3	1/6/2020	2019	\$114.97	\$0.00	\$0.00	\$114.97
INST 4	3/2/2020	2019	\$114.97	\$0.00	\$0.00	\$114.97
	×	Total Due:	\$229.94	\$0.00	\$0.00	\$229.94

Tax Detail			
160 100 100 100 100 100 100 100 100 100	Gross Tax	Credit	Net Tax
State of Nevada	\$38.68	(\$14.55)	\$24.13
▼ <u>Truckee Meadows Fire Dist</u>	\$122.85	(\$46.21)	\$76.64
<u>Y Washoe County</u>	\$316.63	(\$119.09)	\$197.54
▼ Washoe County Sc	\$259.01	(\$97.42)	\$161.59
▼ PLEASANT VALLEY WATER BASIN	\$0.86	\$0.00	\$0.86
Total Tax	\$738.03	(\$277.27)	\$460.76

Payment History					
Tax Year	Bill Number	Receipt Number	Amount Paid	Last Paid	
2019	2019071495	U19.12055	\$114.98	10/7/2019	
2019	2019071495	U19.5818	\$115.84	8/14/2019	

Pay By Check

Please make checks payable to: WASHOE COUNTY TREASURER

Mailing Address: P.O. Box 30039 Reno, NV 89520-3039

Overnight Address: 1001 E. Ninth St., Ste D140 Reno, NV 89512-2845

Change of Address

All requests for a mailing address change must be submitted in writing, including a signature (unless using the online form).

To submit your address change online <u>click here</u>

Address change requests may also be faxed to: (775) 328-3642

Bill Detail

b Back to Account Detail

Change of Address

Print this Page

Washoe County Parcel Information

Parcel ID

Status

04609013

Active

Last Update

11/8/2019 2:08:30

Current Owner: RENO HIGHLANDS 4100 JOY LAKE RD SITUS:

23857 US HIGHWAY 395 S

WASHOE COUNTY NV

RENO, NV 89511

Taxing District

Geo CD:

4000

Legal Description

Lot Block Range 20 SubdivisionName _UNSPECIFIED Township 17 Section 18

Installn	nents					
Period	Due Date	Tax Year	Tax	Penalty/Fee	Interest	Total Due
INST 1	8/19/2019	2019	\$0.00	\$0.00	\$0.00	\$0.00
INST 2	10/7/2019	2019	\$0.00	\$0.00	\$0.00	\$0.00
INST 3	1/6/2020	2019	\$90.46	\$0.00	\$0.00	\$90.46
INST 4	3/2/2020	2019	\$90.46	\$0.00	\$0.00	\$90.46
	-	Total Due:	\$180.92	\$0.00	\$0.00	\$180.92

Tax Detail			
AND THE PROPERTY OF THE PROPER	Gross Tax	Credit	Net Tax
▼ State of Nevada	\$37.35	(\$18.36)	\$18.99
Truckee Meadows Fire Dist	\$118.64	(\$58.33)	\$60.31
▼ Washoe County	\$305.77	(\$150.34)	\$155.43
▼ Washoe County Sc	\$250.13	(\$123.00)	\$127.13
▼ PLEASANT VALLEY WATER BASIN	\$0.86	\$0.00	\$0.86
Total Ta	ex \$712.75	(\$350.03)	\$362.72

Payment History						
Tax Year	Bill Number	Receipt Number	Amount Paid	Last Paid		
2019	2019071315	U19.12100	\$90.47	10/7/2019		
2019	2019071315	U19.5824	\$91.33	8/14/2019		

Pay By Check

Please make checks payable to: WASHOE COUNTY TREASURER

Mailing Address: P.O. Box 30039 Reno, NV 89520-3039

Overnight Address: 1001 E. Ninth St., Ste D140 Reno, NV 89512-2845

Change of Address

All requests for a mailing address change must be submitted in writing, including a signature (unless using the online form).

To submit your address change online click here

Address change requests may also be faxed to: (775) 328-3642

Bill Detail

5 Back to Account Detail

Change of Address

Print this Page

Washoe County Parcel Information

Parcel ID

Status

04609014

Active

Last Update 11/8/2019 2:08:30

Current Owner: RENO HIGHLANDS 4100 JOY LAKE RD SITUS:

23855 US HIGHWAY 395 S

WASHOE COUNTY NV

RENO, NV 89511 Taxing District

Geo CD:

4000

Legal Description

Lot Block Range 20 SubdivisionName _UNSPECIFIED Township 17 Section 18

Installments							
Period	Due Date	Tax Year	Tax	Penalty/Fee	Interest	Total Due	
INST 1	8/19/2019	2019	\$0.00	\$0.00	\$0.00	\$0.00	
INST 2	10/7/2019	2019	\$0.00	\$0.00	\$0.00	\$0.00	
INST 3	1/6/2020	2019	\$89.99	\$0.00	\$0.00	\$89.99	
INST 4	3/2/2020	2019	\$89.99	\$0.00	\$0.00	\$89.99	
	•	Total Due:	\$179.98	\$0.00	\$0.00	\$179.98	

Tax Detail			
Company of the Compan	Gross Tax	Credit	Net Tax
▼ State of Nevada	\$37.35	(\$18.46)	\$18.89
* Truckee Meadows Fire Dist	\$118.64	(\$58.65)	\$59.99
▼ Washoe County	\$305.77	(\$151.16)	\$154.61
▼ Washoe County Sc	\$250.13	(\$123.66)	\$126.47
PLEASANT VALLEY WATER BASIN	\$0.86	\$0.00	\$0.86
Tota	Tax \$712.75	(\$351.93)	\$360.82

Payment History						
Tax Year	Bill Number	Receipt Number	Amount Paid	Last Paid		
2019	2019071069	U19.12100	\$89.99	10/7/2019		
2019	2019071069	U19.5824	\$90.85	8/14/2019		

Pay By Check

Please make checks payable to: WASHOE COUNTY **TREASURER**

Mailing Address: P.O. Box 30039 Reno, NV 89520-3039

Overnight Address: 1001 E. Ninth St., Ste D140 Reno, NV 89512-2845

Change of Address

All requests for a mailing address change must be submitted in writing, including a signature (unless using the online form).

To submit your address change online click here

Address change requests may also be faxed to: (775) 328-3642

Bill Detail

5 Back to Account Detail 19 Change of Address

Print this Page

Washoe County Parcel Information

Parcel ID

Status

04609015

Active

Last Update 11/8/2019 2:08:30

AM

Current Owner: RENO HIGHLANDS 4100 JOY LAKE RD

23853 US HIGHWAY 395 S

WASHOE COUNTY NV

RENO, NV 89511

Taxing District

Geo CD:

4000

Legal Description

Lot Block Range 20 SubdivisionName _UNSPECIFIED Township 17 Section 18

Installn	nents					
Period	Due Date	Tax Year	Tax	Penalty/Fee	Interest	Total Due
INST 1	8/19/2019	2019	\$0.00	\$0.00	\$0.00	\$0.00
INST 2	10/7/2019	2019	\$0.00	\$0.00	\$0.00	\$0.00
INST 3	1/6/2020	2019	\$90.46	\$0.00	\$0.00	\$90.46
INST 4	3/2/2020	2019	\$90.46	\$0.00	\$0.00	\$90.46
		Total Due:	\$180.92	\$0.00	\$0.00	\$180.92

Tax Detail			
	Gross Tax	Credit	Net Tax
▼ State of Nevada	\$37.35	(\$18.36)	\$18.99
▼ Truckee Meadows Fire Dist	\$118.64	(\$58.33)	\$60.31
▼ <u>Washoe County</u>	\$305.77	(\$150.34)	\$155.43
▼ Washoe County Sc	\$250.13	(\$123.00)	\$127.13
→ PLEASANT VALLEY WATER BASIN	\$0.86	\$0.00	\$0.86
Total Tax	\$712.75	(\$350.03)	\$362.72

Payment History					
Tax Year	Bill Number	Receipt Number	Amount Paid	Last Paid	
2019	2019070948	U19.12100	\$90.47	10/7/2019	
2019	2019070948	U19.5824	\$91.33	8/14/2019	

Pay By Check

Please make checks payable to: WASHOE COUNTY

TREASURER

Mailing Address: P.O. Box 30039 Reno, NV 89520-3039

Overnight Address: 1001 E. Ninth St., Ste D140 Reno, NV 89512-2845

Change of Address

All requests for a mailing address change must be submitted in writing, including a signature (unless using the online form).

To submit your address change online <u>click here</u>

Address change requests may also be faxed to: (775) 328-3642

Bill Detail

5 Back to Account Detail

Change of Address

Print this Page

Washoe County Parcel Information

Parcel ID 04609016

Status Active Last Update

11/8/2019 2:08:30 AM

Current Owner:

WORLD PROPERTIES INC 4100 JOY LAKE RD RENO, NV 89511 SITUS:

0 US HIGHWAY 395 S WASHOE COUNTY NV

Taxing District

Geo CD:

4000

Legal Description

Lot Block Range 20 SubdivisionName _UNSPECIFIED Township 17 Section 18

Installn	nents					
Period	Due Date	Tax Year	Tax	Penalty/Fee	Interest	Total Due
INST 1	8/19/2019	2019	\$0.00	\$0.00	\$0.00	\$0.00
		Total Due:	\$0.00	\$0.00	\$0.00	\$0.00

Tax Detail				
		Gross Tax	Credit	Net Tax
▼ State of Nevada		\$0.30	\$0.00	\$0.30
▼ Truckee Meadows Fire Dist		\$0.95	\$0.00	\$0.95
▼ Washoe County		\$2.46	\$0.00	\$2.46
▼ Washoe County Sc		\$1.99	\$0.00	\$1.99
▼ PLEASANT VALLEY WATER BASIN		\$0.86	\$0.00	\$0.86
	Total Tax	\$6.56	\$0.00	\$6.56

Payment F	listory			
Tax Year	Bill Number	Receipt Number	Amount Paid	Last Paid
2019	2019071023	U19.5818	\$6.56	8/14/2019

Pay By Check

Please make checks payable to: WASHOE COUNTY TREASURER

Mailing Address: P.O. Box 30039 Reno, NV 89520-3039

Overnight Address: 1001 E. Ninth St., Ste D140 Reno, NV 89512-2845

Change of Address

All requests for a mailing address change must be submitted in writing, including a signature (unless using the online form).

To submit your address change online click here

Address change requests may also be faxed to: (775) 328-3642

Address change requests may also be mailed to: Washoe County Assessor 1001 E 9th Street Reno, NV 89512-2845

The Washoe County Treasurer's Office makes every effort to produce and publish the most current and accurate information possible. No warranties, expressed or implied, are provided for the data herein, its use, or its interpretation. If you have any questions, please contact us at (775) 328-2510 or tax@washoecounty.us

This site is best viewed using Google Chrome, Internet Explorer 11, Mozilla Firefox or Safari.

Bill Detail

Back to Account Detail

Change of Address

Print this Page

Washoe County Parcel Information

Parcel ID

Status

04609017

Active

Last Update 11/8/2019 2:08:30 AM

SITUS:

WORLD PROPERTIES INC 4100 JOY LAKE RD RENO, NV 89511

0 US HIGHWAY 395 S WASHOE COUNTY NV

Taxing District

Current Owner:

4000

Geo CD:

Legal Description

Lot Block Range 20 SubdivisionName _UNSPECIFIED Township 17 Section 18

Installn	nents					
Period	Due Date	Tax Year	Tax	Penalty/Fee	Interest	Total Due
INST 1	8/19/2019	2019	\$0.00	\$0.00	\$0.00	\$0.00
INST 2	10/7/2019	2019	\$0.00	\$0.00	\$0.00	\$0.00
INST 3	1/6/2020	2019	\$122.84	\$0.00	\$0.00	\$122.84
INST 4	3/2/2020	2019	\$122.84	\$0.00	\$0.00	\$122.84
Total Due:		\$245.68	\$0.00	\$0.00	\$245.68	

Tax Detail				
3		Gross Tax	Credit	Net Tax
▼ State of Nevada	,	\$40.32	(\$14.54)	\$25.78
▼ Truckee Meadows Fire Dist		\$128.09	(\$46.20)	\$81.89
		\$330.11	(\$119.05)	\$211.06
▼ Washoe County Sc		\$270.05	(\$97.40)	\$172.65
▼ PLEASANT VALLEY WATER BASIN		\$0.86	\$0.00	\$0.86
	Total Tax	\$769.43	(\$277.19)	\$492.24

Payment H	listory			
Tax Year	Bill Number	Receipt Number	Amount Paid	Last Paid
2019	2019070867	U19.12055	\$122.85	10/7/2019
2019	2019070867	U19.5818	\$123.71	8/14/2019

Pay By Check

Please make checks payable to: WASHOE COUNTY TREASURER

Mailing Address: P.O. Box 30039 Reno, NV 89520-3039

Overnight Address: 1001 E. Ninth St., Ste D140 Reno, NV 89512-2845

Change of Address

All requests for a mailing address change must be submitted in writing, including a signature (unless using the online form).

To submit your address change online click here

Address change requests may also be faxed to: (775) 328-3642

Bill Detail

5 Back to Account Detail

Change of Address

Print this Page

Washoe County Parcel Information

Parcel ID

Status

04609018

Active

Last Update 11/8/2019 2:08:30

AM

Current Owner: WORLD PROPERTIES INC 4100 JOY LAKE RD **RENO, NV 89511**

SITUS:

0 US HIGHWAY 395 S WASHOE COUNTY NV

Taxing District

Geo CD:

4000

Legal Description

Lot Block Range 20 SubdivisionName _UNSPECIFIED Township 17 Section 18

Installn	nents						-
Period	Due Date	Tax Year	Tax	Penalty/Fee	Interest	Total Due	
INST 1	8/19/2019	2019	\$0.00	\$0.00	\$0.00	\$0.00	
INST 2	10/7/2019	2019	\$0.00	\$0.00	\$0.00	\$0.00	
INST 3	1/6/2020	2019	\$114.97	\$0.00	\$0.00	\$114.97	-
INST 4	3/2/2020	2019	\$114.97	\$0.00	\$0.00	\$114.97	- contract
		Total Due:	\$229.94	\$0.00	\$0.00	\$229.94	***************************************

Tax Detail			
	Gross Tax	Credit	Net Tax
→ State of Nevada	\$38.68	(\$14.55)	\$24.13
▼ <u>Truckee Meadows Fire Dist</u>	\$122.85	(\$46.21)	\$76.64
▼ Washoe County	\$316.63	(\$119.09)	\$197.54
▼ Washoe County Sc	\$259.01	(\$97.42)	\$161.59
▼ PLEASANT VALLEY WATER BASIN	\$0.86	\$0.00	\$0.86
Total	Tax \$738.03	(\$277.27)	\$460.76

Payment History						
Tax Year	Bill Number	Receipt Number	Amount Paid	Last Paid		
2019	2019070801	U19.12055	\$114.98	10/7/2019		
2019	2019070801	U19.5818	\$115.84	8/14/2019		

Pay By Check

Please make checks payable to: WASHOE COUNTY

TREASURER

Mailing Address: P.O. Box 30039 Reno, NV 89520-3039

Overnight Address: 1001 E. Ninth St., Ste D140 Reno, NV 89512-2845

Change of Address

All requests for a mailing address change must be submitted in writing, including a signature (unless using the online form).

To submit your address change online click here

Address change requests may also be faxed to: (775) 328-3642

Bill Detail

5 Back to Account Detail Change of Address Washoe County Parcel Information Last Update Status 11/8/2019 2:08:30 Parcel ID MA Active 04609023 SITUS: 0 US HIGHWAY 395 S

Print this Page

Current Owner: RENO HIGHLANDS 4100 JOY LAKE RD RENO, NV 89511

WASHOE COUNTY NV

Geo CD:

Taxing District 4000

legal Description Lot Block Range 20 SubdivisionName_UNSPECIFIED Township 17 Section 18

Installm	ents	Tax Year	Tax	Penalty/Fee	Interest \$0.00	Total Due \$0.00
eriod	Due Date	2019	\$0.00	\$0.00	\$0.00	\$0.00
INST 1	8/19/2019	the China and the second designation of the State of	\$0.00	\$0.00		\$82.12
INST 2	10/7/2019	2019	\$82.12	\$0.00	\$0.00	\$82.12
INST 3	1/6/2020	2019	\$82.12	\$0.00	\$0.00	
INST 4	3/2/2020	2019 Total Due:	\$164.24	\$0.00	\$0.00	\$164.24

Tax Detail	Gross Tax	Credit (\$18.47)	Net Tax \$17.23
	\$35.70	(\$58.65)	\$54.75
▼ State of Nevada	\$113.40	(\$151.16)	\$141.09
▼ Truckee Meadows Fire Dist	\$292.25	(\$123.66)	\$115.43
▼ Washoe County	\$239.09	\$0.00	\$0.86
We shoo County SC	\$0.86	The same of the sa	\$329.30
▼ <u>Washoe Count</u> , ▼ <u>PLEASANT VALLEY WATER BASIN</u> Total Tax	\$681.30	(\$351.94)	The second second

	2 - M	The second secon		
Payment H	istory	Recept Number	Amount	Last Paid 10/7/2019
Tax Year	· ··· at · · · · · · · · · · · · · · · ·	U19,12100		8/14/2019
	2019070567	U195824		

Pay By Check

Please make checks payable to: WASHOE COUNTY TREASURER

Mailing Address: P.O. Box 30039 Reno, NV 89520-3039

Overnight Address: 1001 E. Ninth St., Ste D140 Reno, NV 89512-2845

Change of Address

All requests for a mailing address change must be submitted in writing, including a signature (unless using the online form).

To submit your address change online click here

Address change requests may also be faxed to: (775) 328-3642

Bill Detail

5 Back to Account Detail

Change of Address

Print this Page

Washoe County Parcel Information

Parcel ID

Status

Last Update

04609024

Active

11/8/2019 2:08:30 AM

Current Owner:

WORLD PROPERTIES INC 4100 JOY LAKE RD

SITUS: 23795 US HIGHWAY 395 S

WASHOE COUNTY NV

RENO, NV 89511

Taxing District

Geo CD:

4000

Legal Description

Lot Block Range 20 SubdivisionName _UNSPECIFIED Township 17 Section 18

Installn	nents					
Period	Due Date	Tax Year	Tax	Penalty/Fee	Interest	Total Due
INST 1	8/19/2019	2019	\$0.00	\$0.00	\$0.00	\$0.00
INST 2	10/7/2019	2019	\$0.00	\$0.00	\$0.00	\$0.00
INST 3	1/6/2020	2019	\$82.12	\$0.00	\$0.00	\$82.12
INST 4	3/2/2020	2019	\$82.12	\$0.00	\$0.00	\$82.12
	In the second se	Total Due:	\$164.24	\$0.00	\$0.00	\$164.24

Tax Detail			
	Gross Tax	Credit	Net Tax
▼ State of Nevada	\$35.70	(\$18.47)	\$17.23
▼ Truckee Meadows Fire Dist	\$113.40	(\$58.65)	\$54.75
▼ Washoe County	\$292.25	(\$151.16)	\$141.09
▼ Washoe County Sc	\$239.09	(\$123.66)	\$115.43
▼ PLEASANT VALLEY WATER BASIN	\$0.86	\$0.00	\$0.86
Total ⁻	Tax \$681.30	(\$351.94)	\$329.36

Payment F	listory			
Tax Year	Bill Number	Receipt Number	Amount Paid	Last Paid
2019	2019070902	U19.12055	\$82.13	10/7/2019
2019	2019070902	U19.5818	\$82.99	8/14/2019

Pay By Check

Please make checks payable to: WASHOE COUNTY **TREASURER**

Mailing Address: P.O. Box 30039 Reno, NV 89520-3039

Overnight Address: 1001 E. Ninth St., Ste D140 Reno, NV 89512-2845

Change of Address

All requests for a mailing address change must be submitted in writing, including a signature (unless using the online form).

To submit your address change online click here

Address change requests may also be faxed to: (775) 328-3642

Bill Detail

Back to Account Detail

Change of Address

Print this Page

Washoe County Parcel Information

Parcel ID

Status

04609025

Active

Last Update 11/8/2019 2:08:30

AM

Current Owner: WORLD PROPERTIES INC

4100 JOY LAKE RD **RENO, NV 89511**

SITUS:

23805 US HIGHWAY 395 S

WASHOE COUNTY NV

Taxing District 4000

Geo CD:

Legal Description

Lot Block Range 20 SubdivisionName _UNSPECIFIED Township 17 Section 18

Installn	nents					
Period	Due Date	Tax Year	Tax	Penalty/Fee	Interest	Total Due
INST 1	8/19/2019	2019	\$0.00	\$0.00	\$0.00	\$0.00
INST 2	10/7/2019	2019	\$0.00	\$0.00	\$0.00	\$0.00
INST 3	1/6/2020	2019	\$174.72	\$0.00	\$0.00	\$174.72
INST 4	3/2/2020	2019	\$174.72	\$0.00	\$0.00	\$174,72
ACLY MINES		Total Due:	\$349.44	\$0.00	\$0.00	\$349.44

Tax Detail			
	Gross Tax	Credit	Net Tax
▼ State of Nevada	\$44.48	(\$7.81)	\$36.67
Truckee Meadows Fire Dist	\$141.28	(\$24.81)	\$116.47
<u>Washoe County</u>	\$364.12	(\$63.94)	\$300.18
▼ Washoe County Sc	\$297.86	(\$52.29)	\$245.57
PLEASANT VALLEY WATER BASIN	\$0.86	\$0.00	\$0.86
Total Tax	\$848.60	(\$148.85)	\$699.75

Payment I	listory			
Tax Year	Bill Number	Receipt Number	Amount Paid	Last Paid
2019	2019071307	U19.12055	\$174.72	10/7/2019
2019	2019071307	U19.5818	\$175.59	8/14/2019

Pay By Check

Please make checks payable to: WASHOE COUNTY

TREASURER

Mailing Address: P.O. Box 30039 Reno, NV 89520-3039

Overnight Address: 1001 E. Ninth St., Ste D140 Reno, NV 89512-2845

Change of Address

All requests for a mailing address change must be submitted in writing, including a signature (unless using the online form).

To submit your address change online click here

Address change requests may also be faxed to: (775) 328-3642

Bill Detail

Back to Account Detail

Change of Address

B Print this Page

Washoe County Parcel Information

Parcel ID 04609026 Status

Active

Last Update 11/8/2019 2:08:30 AM

SITUS:

0 US HIGHWAY 395 S WASHOE COUNTY NV

RENO, NV 89511 **Taxing District**

Current Owner:

4100 JOY LAKE RD

WORLD PROPERTIES INC

Geo CD:

4000

Legal Description

Lot Block Range 19 SubdivisionName _UNSPECIFIED Township 17 Section 13

Installn	ients		Observation and the second			
Period	Due Date	Tax Year	Tax	Penalty/Fee	Interest	Total Due
INST 1	8/19/2019	2019	\$0.00	\$0.00	\$0.00	\$0.00
		Total Due:	\$0.00	\$0.00	\$0.00	\$0.00

Tax Detail			
	Gross Tax	Credit	Net Tax
▼ State of Nevada	\$3.54	(\$0.59)	\$2.95
▼ Truckee Meadows Fire Dist	\$11.23	(\$1.87)	\$9.36
▼ Washoe County	\$28.95	(\$4.82)	\$24.13
▼ Washoe County Sc	\$23.68	(\$3.96)	\$19.72
PLEASANT VALLEY WATER BASIN	\$0.86	\$0.00	\$0.86
Total Tax	\$68.26	(\$11.24)	\$57.02

Payment I	listory			
Tax Year	Bill Number	Receipt Number	Amount Paid	Last Paid
2019	2019071287	U19.5818	\$57.02	8/14/2019

Pay By Check

Please make checks payable to: WASHOE COUNTY **TREASURER**

Mailing Address: P.O. Box 30039 Reno, NV 89520-3039

Overnight Address: 1001 E. Ninth St., Ste D140 Reno, NV 89512-2845

Change of Address

All requests for a mailing address change must be submitted in writing, including a signature (unless using the online form).

To submit your address change online click here

Address change requests may also be faxed to: (775) 328-3642

Address change requests may also be mailed to: Washoe County Assessor 1001 E 9th Street Reno, NV 89512-2845

The Washoe County Treasurer's Office makes every effort to produce and publish the most current and accurate information possible. No warranties, expressed or implied, are provided for the data herein, its use, or its interpretation. If you have any questions, please contact us at (775) 328-2510 or tax@washoecounty.us

This site is best viewed using Google Chromo, Internet Explorer 11, Mozilla Firefox or Safari.

Amendment of Conditions Application Supplemental Information

(All required Information may be separately attached)

Required Information

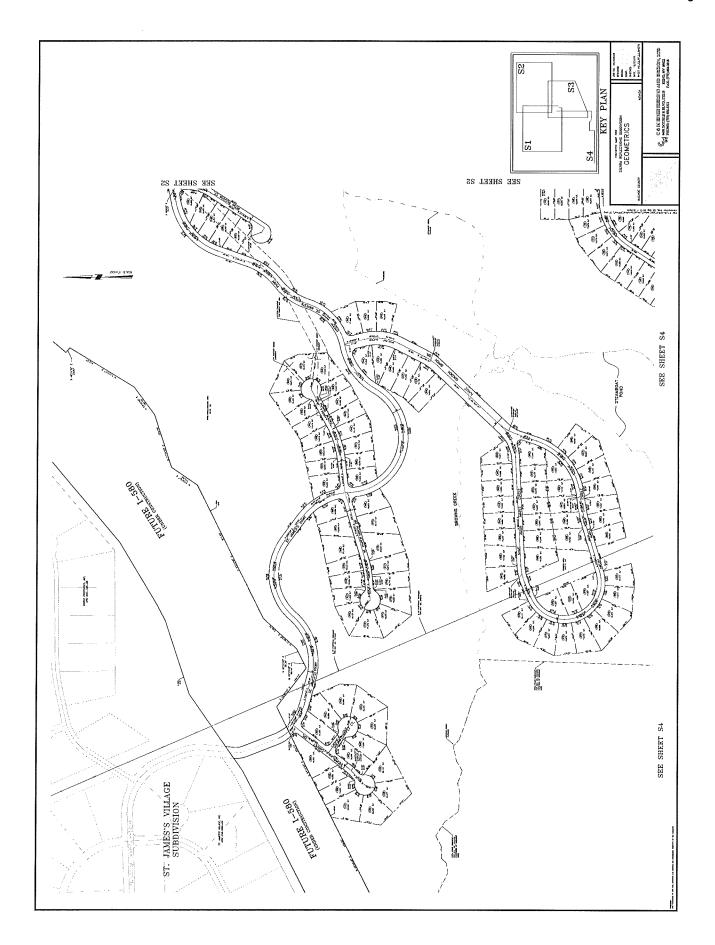
- 1. The following information is required for an Amendment of Conditions:
 - a. Provide a written explanation of the proposed amendment, why you are asking for the amendment, and how the amendment will modify the approval.
 - b. Identify the specific Condition or Conditions that you are requesting to amend.
 - c. Provide the requested amendment language to each Condition or Conditions, and provide both the **existing** and **proposed condition(s)**.

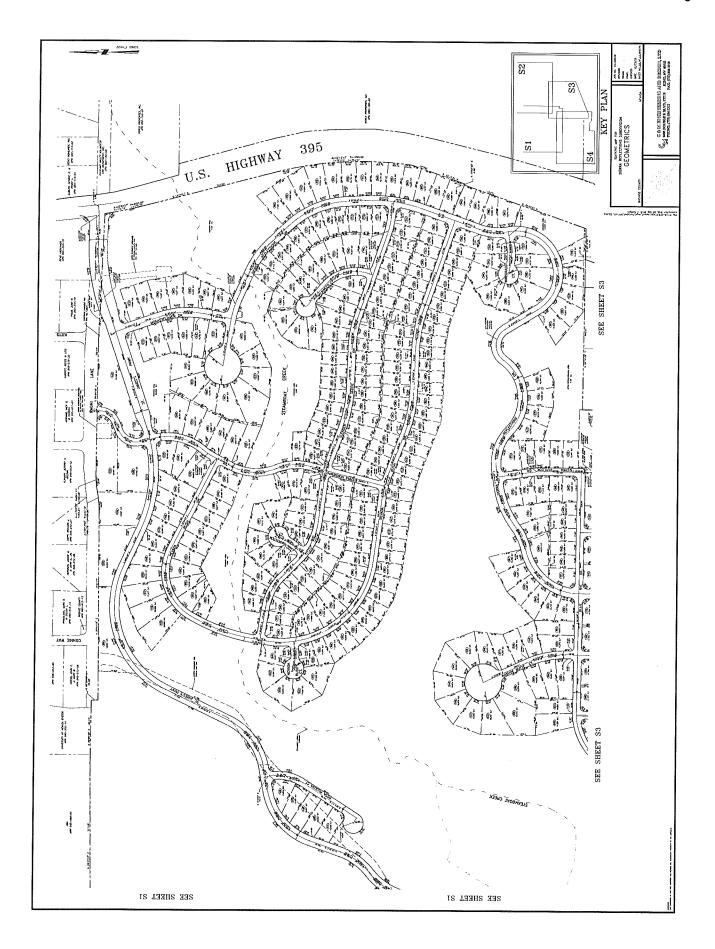
We are requesting a condition amendment to add a condition of approval to allow for a two-year extension of the time frame to record a final map. The current approved development agreement expires on June 14th, 2020. Thus, we are requesting a condition amendment to allow for a new development agreement to be approved and recorded that will allow the tentative map to stay active as long as a final map is recorded by June 14, 2022. The attached cover letter specifically details the reasons behind the request. Condition as follows:

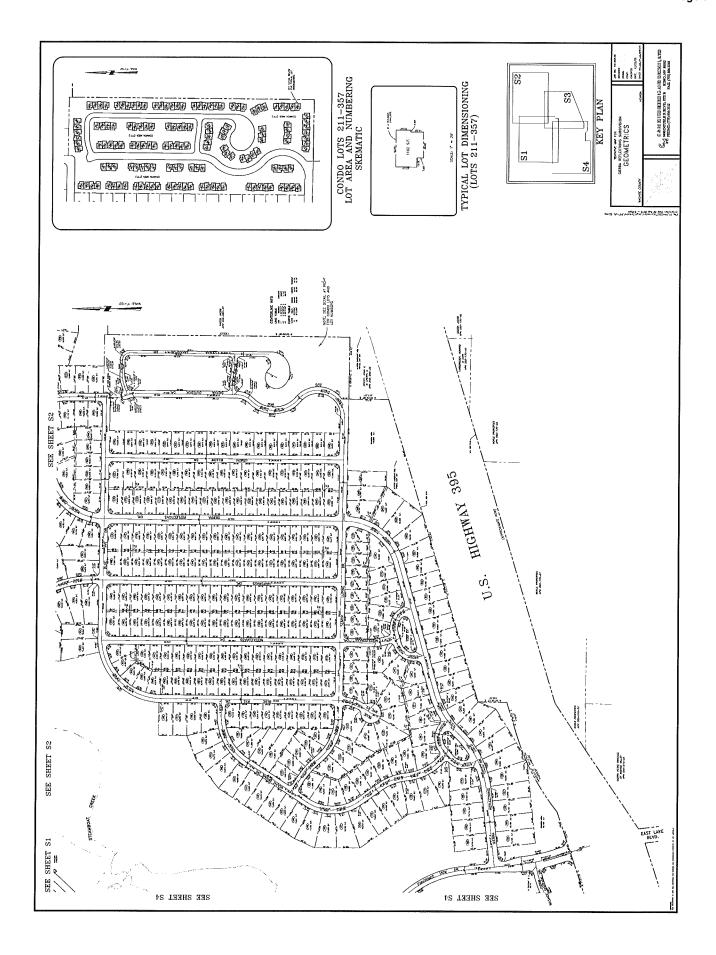
- 1. The first Final Map shall be recorded on or before June 14, 2022.
- 2. Describe any potential impacts to public health, safety, or welfare that could result from granting the amendment. Describe how the amendment affects the required findings as approved.

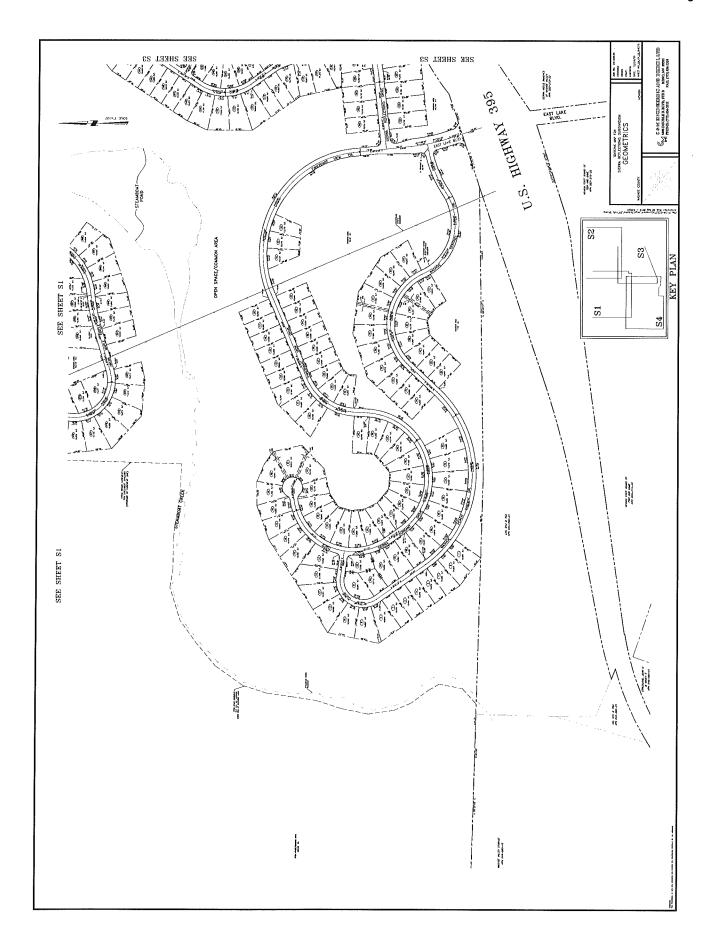
An extension of time will in no way affect public health, safety, or welfare of the community but simply reflects the fact that the great recession and delays in the construction of Reach 3 and Reach 4 sanitary sewer line have prevented the project form moving forward. In fact, based on the engineering and planning work done to date and work with county staff on what constitutes substantial conformance, we are confident that the project as developed will be superior to that anticipated when the project was approved.

Thus, all of the findings can still be made per the original approval.









	2019	2019 PUBLIC HEARING APPLICATION AND MEETING DATES	RING APPLICA	ATION AND M	EETING DATE	S	
				PARCEL MAP REVIEW	AP REVIEW	MASTER PLAN	PLAN
PLANNING	OMMISSION	PLANNING COMMISSION BOARD OF ADJUSTMENT	DJUSTMENT	COMM	COMMITTEE	AMENDMENTS	IENTS
							Tentative
	Tentative		Tentative		Tentative		PC
Intake	Meeting	Intake	Meeting	Intake	Meeting	Intake	Meeting
Date	Date	Date	Date	Date	Date	Date	Date
11/15/2018	01/02/2019			11/15/2018	01/10/2019		
12/15/2018	02/05/2019	12/15/2018	02/07/2019	12/15/2018	02/14/2019		
01/15/2019	03/05/2019	01/15/2019	03/07/2019	01/15/2019	03/14/2019	01/15/2019	TBD
02/15/2019	04/02/2019	02/15/2019	04/04/2019	02/15/2019	04/11/2019		
03/15/2019	05/07/2019	03/15/2019	05/02/2019	03/15/2019	05/09/2019		
04/15/2019	06/04/2019	04/15/2019	06/06/2019	04/15/2019	06/13/2019		
05/15/2019	07/02/2019	05/15/2019	خ	05/15/2019	07/11/2019	05/15/2019	TBD
06/17/2019	08/06/2019	06/17/2019	08/01/2019	06/17/2019	08/08/2019		
07/15/2019	09/03/2019			07/15/2019	09/12/2019		
08/15/2019	10/01/2019	08/15/2019	10/03/2019	08/15/2019	10/10/2019		
09/16/2019	11/05/2019			09/16/2019	11/14/2019	09/16/2019	TBD
10/15/2019	12/03/2019	10/15/2019	12/05/2019	10/15/2019	12/12/2019		
11/15/2019	01/07/2020			11/15/2019	01/09/2020		
12/16/2019	02/04/2020	12/16/2019	02/06/2020	12/16/2019	02/13/2020		

DEVELOPMENT CODE (Washoe County Code Chapter 110) MASTER FEE SCHEDULE Applications accepted by CSD, Planning and Building

		COMMU	NITY SI	COMMUNITY SERVICES DEPARTMENT	PARTME	NT FEES	S	HEALT	HEALTH FEES	
		Planning		Engi	Engineering		Parks	Health	Health District	
APPLICATIONS	PLANNING	PLANNING NOTICING	RTF	ENGINEERING UTILITIES	UTILITIES	RTF	PARKS R	RTF ENVIRON.	ENVIRON. VECTOR	TOTAL
ABANDONMENT										
Not Tahoe	\$1,111	\$200	\$52.44	\$195	\$26	\$8.84	1	\$180	-	\$1,773.28
Tahoe	\$1,111	\$200	\$52.44	\$195	-	\$7.80	1	\$180	-	\$1,746.24
ADMINISTRATIVE PERMIT										
Not Tahoe	\$1,265	\$200	\$58.60	\$65	\$38	\$4.12		\$180	\$309	\$2.119.72
Tahoe	\$1,265	\$200	\$58.60	\$65		\$2.60		\$180		
AGRICULTURAL EXEMPTION LAND DIVISION	\$250		\$10.00	\$500		\$20.00	1	\$1,864		
AMENDMENT OF CONDITIONS	\$200	\$200	\$36.00	\$390		\$15.60		1	1	\$1,341.60
APPEALS/INITATION OF REVOCATION										
No Map	\$803	\$200	\$40.12	•						\$1.043.12
With Map	\$803	\$200	\$40.12	\$390	-	\$15.60	1	1		\$1.448.72
Administrative/Code Enforcement Decision							1	•	-	\$0.00
BOUNDARY LINE ADJUSTIMENT										
Not Tahoe	\$51		\$2.04	\$268	\$38	\$12.24		\$180		\$551.28
Tahoe	\$51	1	\$2.04	\$268	-	\$10.72	1	\$180	-	\$511.76
COOPERATIVE PLANNING	\$1,230	1	\$49.20	•	•		1		-	\$1.279.20
DETACHED ACCESSORY DWELLING ADMIN REVIEW										
Not Tahoe	\$1,000	\$200	\$48.00	\$65	\$203	\$10.72		\$592		\$2,118.72
Tahoe	\$1,000	\$200	\$48.00	\$121		\$4.84	-	\$592		\$1,965.84
DEVELOPMENT AGREEMENT										
Less Than 5 Parcels	\$3,500	\$200	\$148.00		-			\$592	\$233	\$4.673.00
5 or More Parcels (See Note 1)	\$5,000	\$200	\$208.00	1	-		1	\$592		
DEVELOPMENT CODE AMENDMENT	\$2,242	\$200	\$97.68	\$1,299	1	\$51.96	1	-		\$3,890.64
DIRECTOR'S MODIFICATION OF STANDARDS	\$338	23 134 1,28	\$13.52		-			1		\$351.52
DISPLAY VEHICLES	\$65		\$2.60	-	-		1	\$180		\$247.60
		and the state of t	A CONTRACTOR OF THE PARTY OF TH							

In accordance with Nevada Revised Statutes, application fees must be deposited the day of receipt. This does not guarantee the application is complete.

RTF = Regional Technology Fee. Adopted by the BCC on June 28, 2016 and is effective whent he Regional License Platform (Accela) goes live. The RTF is 4% of each fee component. Health RTFs are included as a component of the Health fee.